

India Basin Shoreline Park

SF BAY TRAIL STEERING COMMITTEE PRESENTATION


March 28, 2024







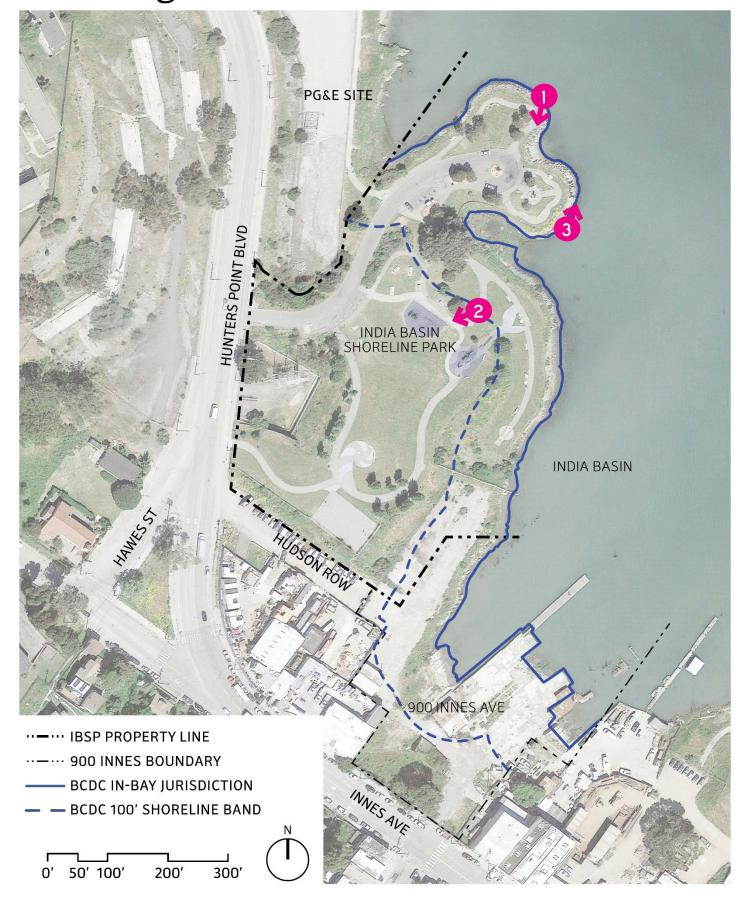
Project Location






900 Innes: Construction Completion Anticipated Summer 2024 IBSP: Construction Start Summer 2024

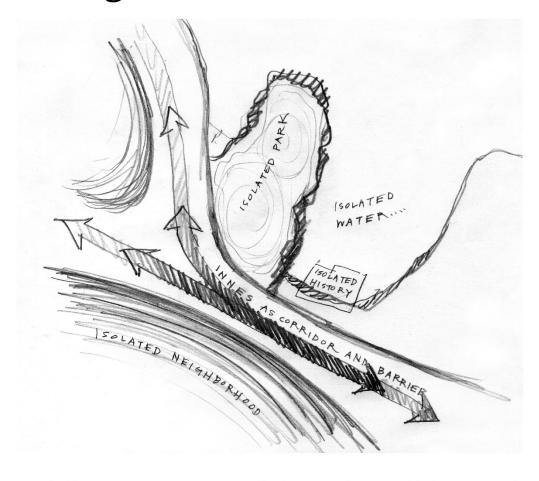
Existing Site

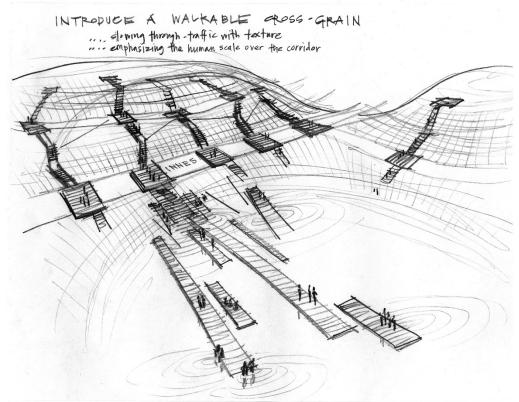







Design Goal: Prioritize Access & Connection







Equitable Development Plan

- Support the development of the India Basin Waterfront Parks designed in partnership with the Bayview-Hunters Point community
- Stimulate local hiring through job training for constructionn activities, park-related concession opportunities, and recreation leadership positions.
- Create opportunities to address issues of social and environmental justice, equity, and inclusion within the Bayview Hunter's Point communities.
- Construct more usable open space to address the population growth in a high-need and emerging neighborhood and improve recreational amenities to existing residents.



On-site Engagement



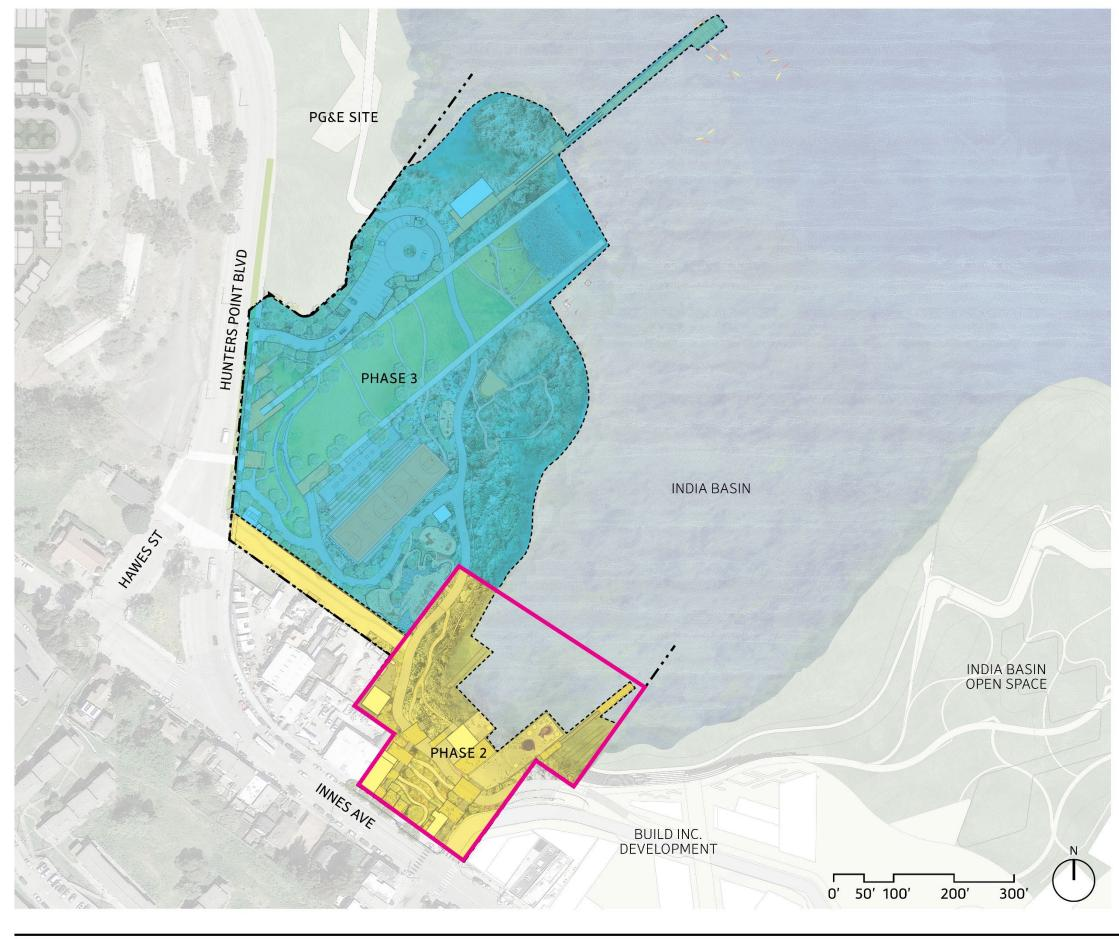
Sample Board



Project Goals

- 1. Uphold Community Priorities
- 2. Connect and Provide Access
- 3. Create and Enhance Natural Habitat
- 4. Adapt to Sea Level Rise





Phase 1: Remediation Phase (March 2021- August 2022)

The remediation project removed contaminated soil and sediment left behind from industrial boat building and vessel repair activites and restored and capped the site with clean fill. Contaminated marine debris, abandoned structures, and deteriorated concrete was also removed to enable future park development.

Phase 2: 900 Innes (September 2022- July 2024)

Project is in construction. The concrete piles and slabs for Pier 1 and Pier 2 are completed and work is ongoing for the Food Pavilion, Shop Building, and Maintenance Building. Restoration work on the Shipwright's cottage is underway.

Phase 3: IBSP (Fall 2024 - Summer 2026)

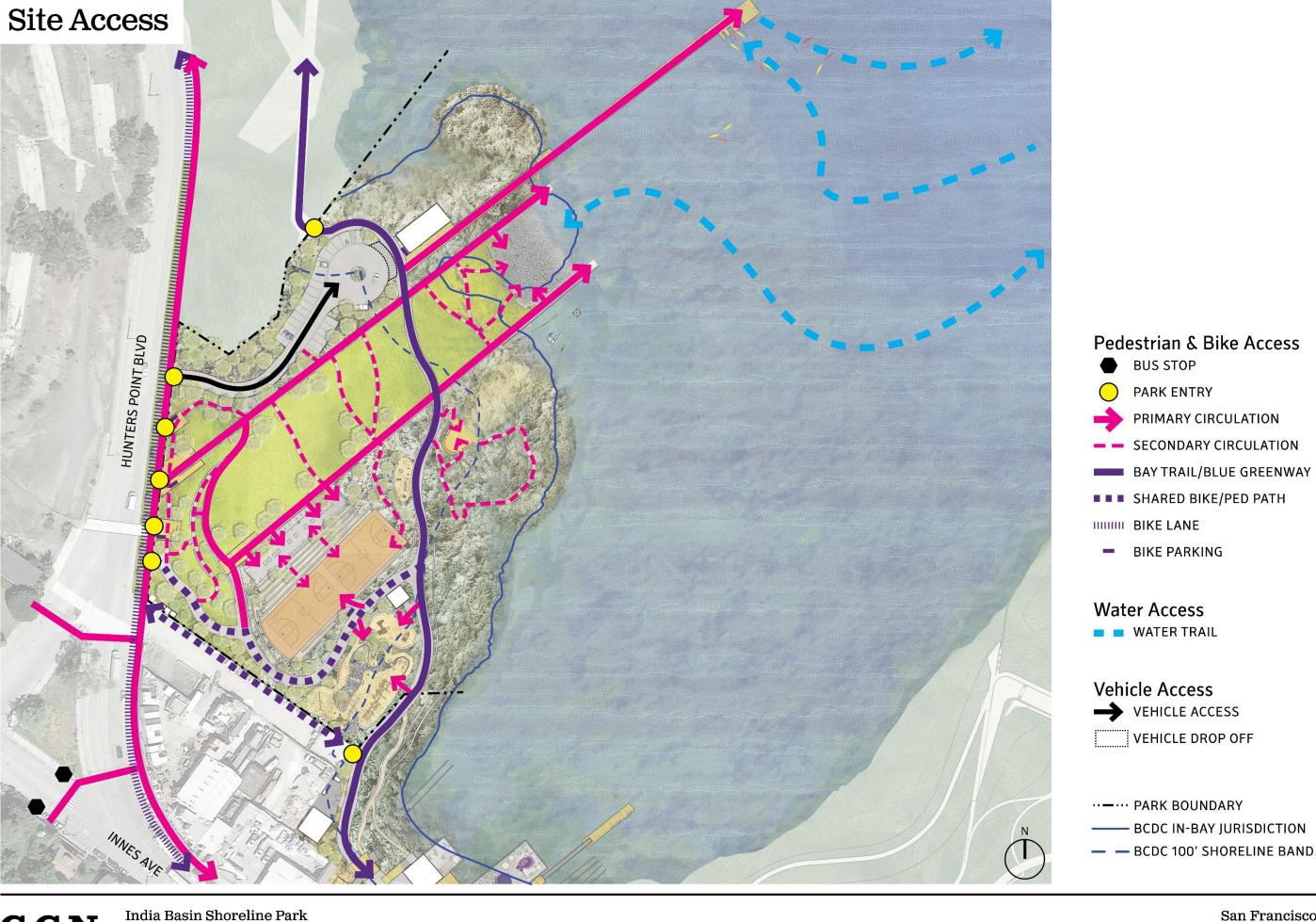
The final phase of the project is currently under permit review. The design team has completed 90% construction documents as this design was developed in parallel with Phase 1 of 900 Innes.

PHASE 1: REMEDIATION LOW

PHASE 2: 900 INNES

PHASE 3: INDIA BASIN SHORELINE PARK

---- PROPERTY LINE





















Bay Trail Context

Bay Trail @ PG&E Site, North of IBSP



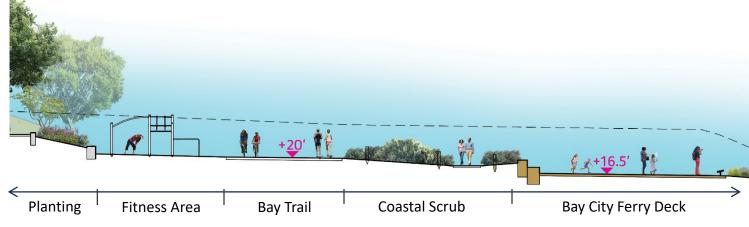
Bay Trail @ 900 Innes, South of IBSP

• 14'-10" to 16'-10" paved in most areas





Bay Trail at IBSP



Section A:A

