# RESILIENT SOUTH CITY

## SOUTH SAN FRANCISCO, SAN MATEO COUNTY

Resilient by Design Bay Area Challenge

May 2018



#### RESILIENT EX CHALLENGE BY DESIGN

#### **Our Team**

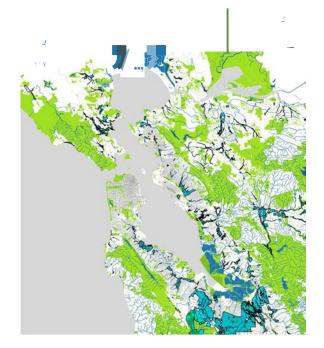
The HASSELL+ team understands water. We understand designing for water, living with water and the immense social potential that waterfront places offer communities when they are connected to them.

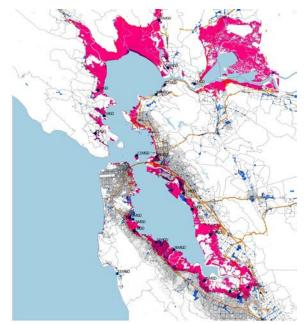
The Challenge

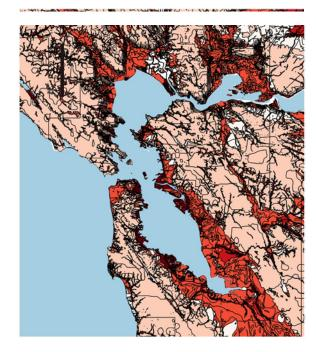
A year-long **collaborative design challenge** bringing together local residents, public officials and local, national and international experts to develop innovative community-based solutions that will strengthen our region's resilience to sea level rise, severe storms, flooding and earthquakes

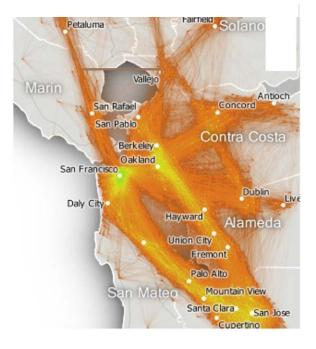


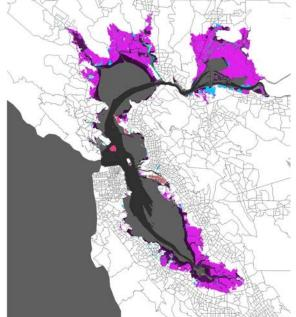


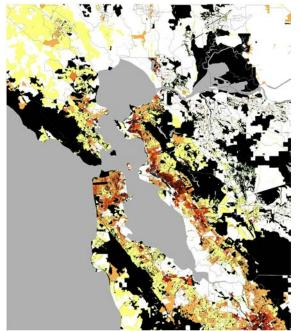


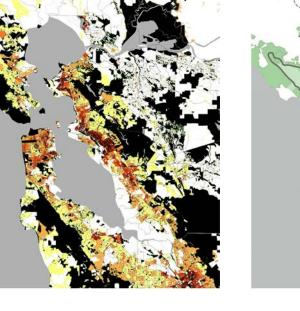


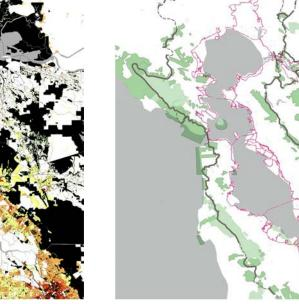


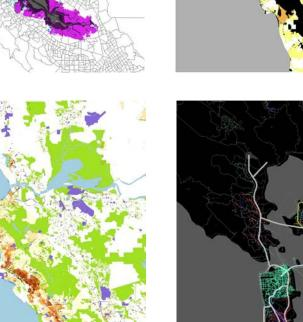




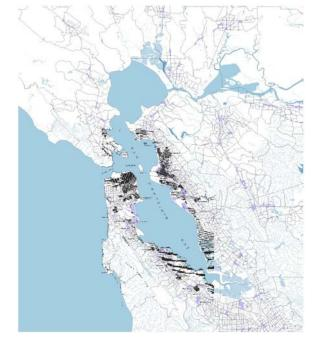


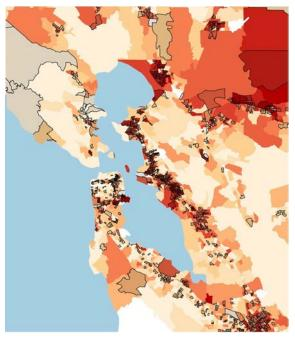


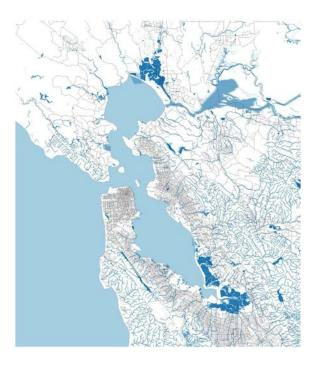




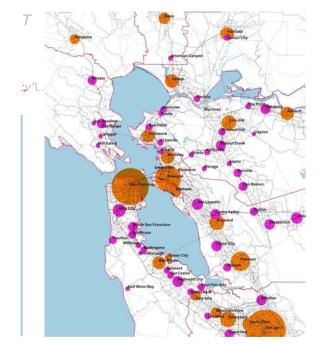


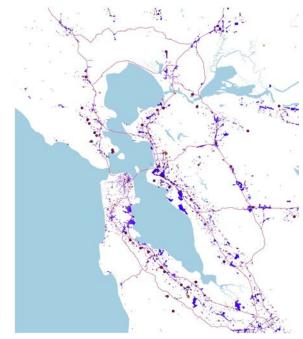


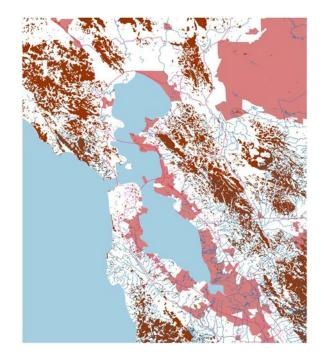


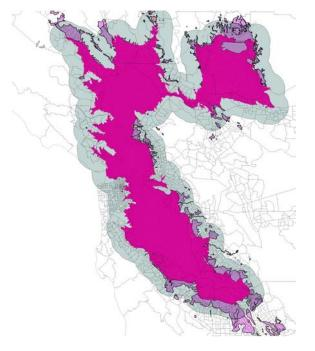


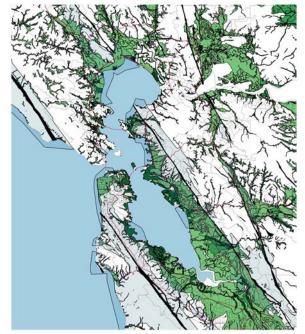












#### how do disasters change the VALUE we PLACE ON **PARKS?**

"We lived on Fillmore. From there we were chased up to the park, on Steiner and Clay, slept a night and watched the city burn. The next morning we were chased to Presidio."

Evacuated San Francisco Resident





2017 Sononma Fairgrounds October 2017, source: <u>http://www.pressdemocrat.com</u>

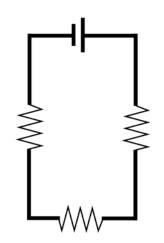
Presidio after 1906 earthquake source: http://abc7news.com

"We're here until we can work out where to go next. It's been hard to find information but once we got here and spoke with others in the community... it certainly helped"

**Evacuated Sonoma Resident** 

#### FROM A LOOP

Bay Trail Ridge Trail BART/CalTrain/Freeways/Priority Development Zones



=vulnerable



#### FROM A LOOP...

#### COLLECT

Defining renewal corridors linked to transit Creating spaces for water and people Allowing for emergency gathering and organisation Creating places for celebration and community-building



## FROM A LOOP... ...TO A NETWORK

#### COLLECT

Defining renewal corridors linked to transit Creating spaces for water and people Allowing for emergency gathering and organisation

#### CONNECT

Turning a loop into a network Connecting the Bay and Ridge Trails Creating "streets of retreat" up and down New cross-bay ferry connections



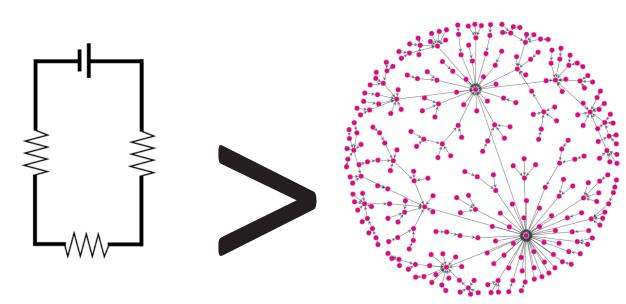
## FROM A LOOP... ...TO A NETWORK

#### COLLECT

Defining renewal corridors linked to transit Creating spaces for water and people Allowing for emergency gathering and organisation

#### CONNECT

Turning a loop into a network Connecting the Bay and Ridge Trails Creating "streets of retreat" up and down New cross-bay ferry connections

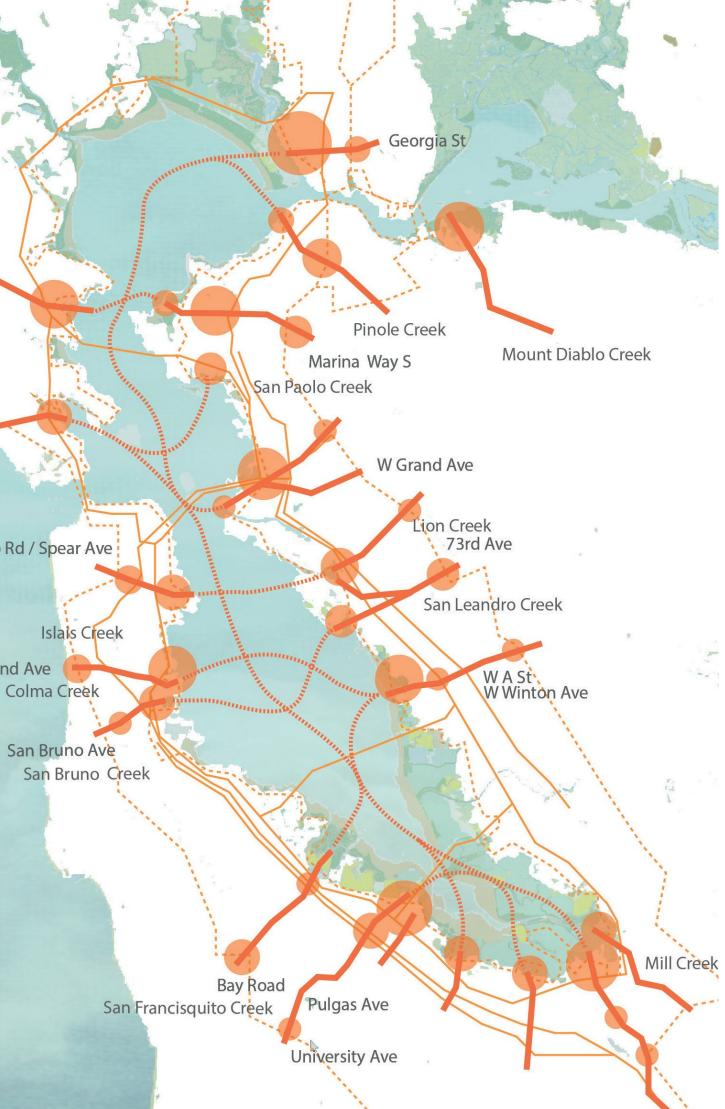


**Donahue St** 

San Rafaet Creek

Palou Ave/ Crisp Rd / Spear Ave

Grand Ave Colma Creek





## SOUTH CITY STOREFRONT

"A little higher.... Yeh that's the spot. It floods there sometimes... plus it's hard to cross the street! I'm no expert but I've got a couple of ideas..."

-----



In those days, one would head for the beach with his bathing trunks and a towel. No time's no snacks, no bottled water, etc.

.Just salt water and sunshine" - Karl Rolih, past resident

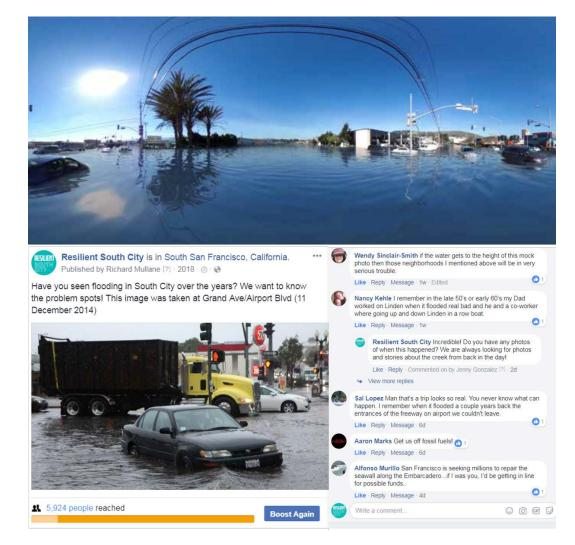
### ANALYSIS: HISTORIC HYDROLOGY 1896

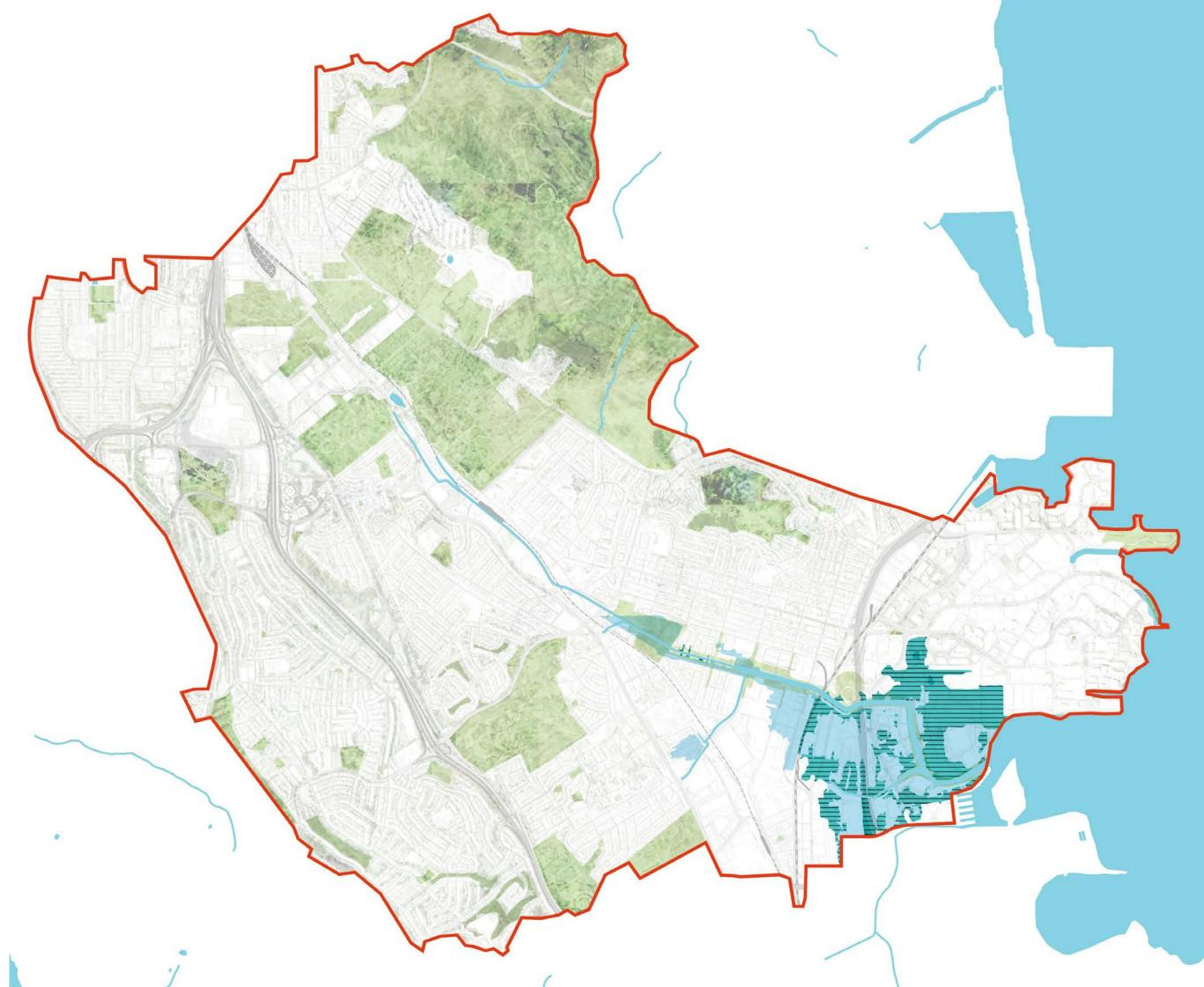
1

..

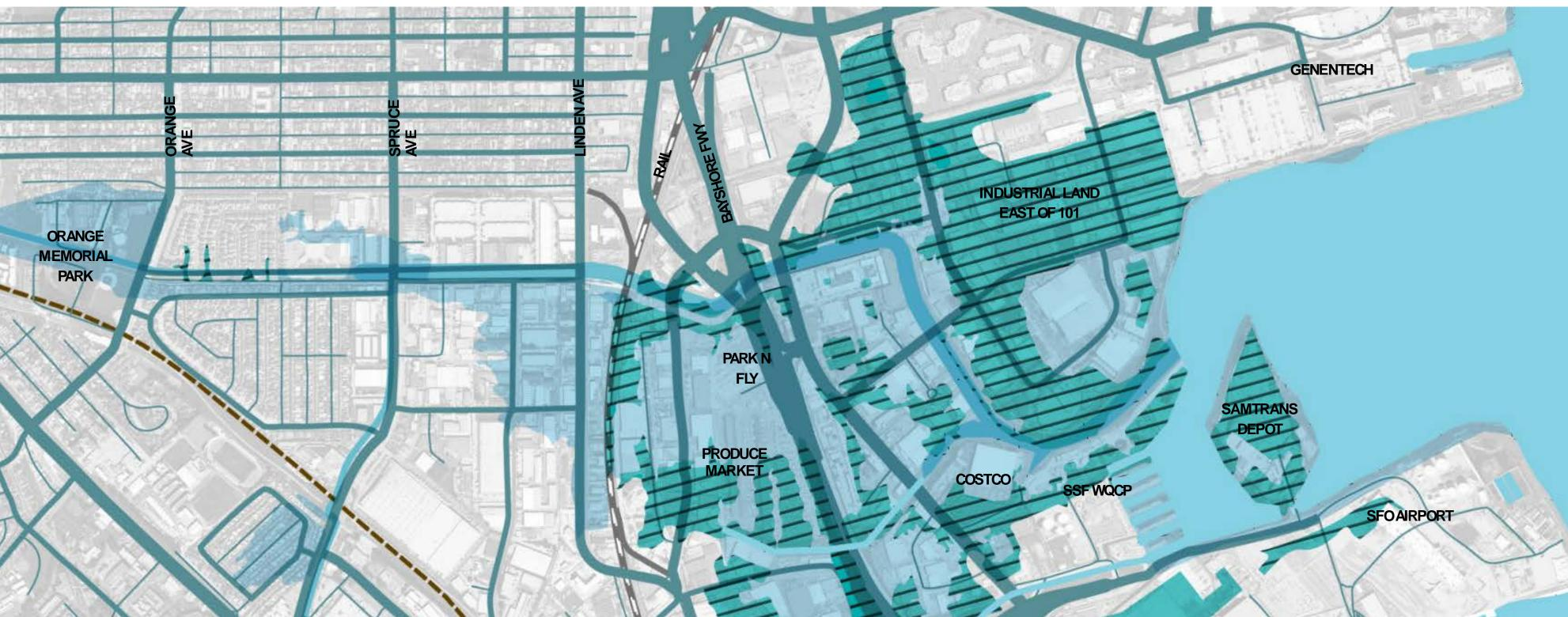


#### ANALYSIS: FEMA FLOOD ZONE

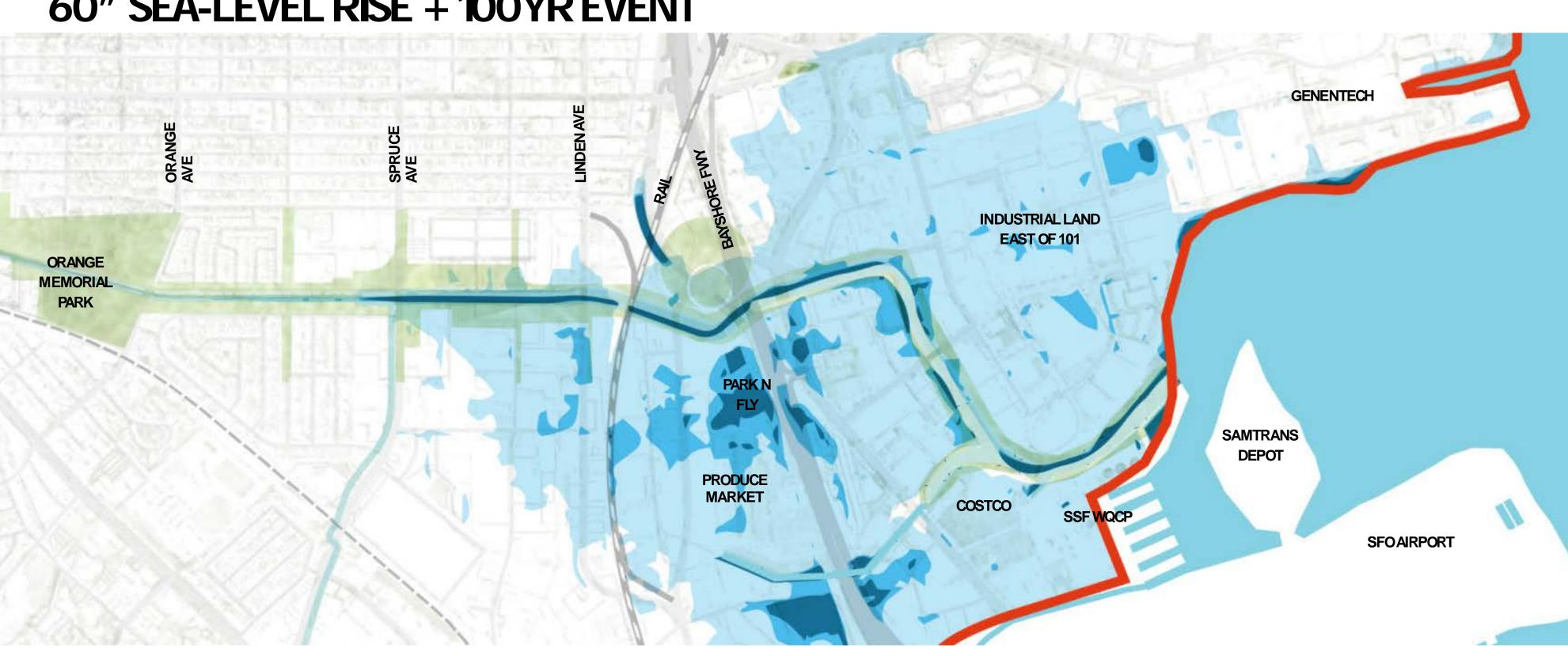




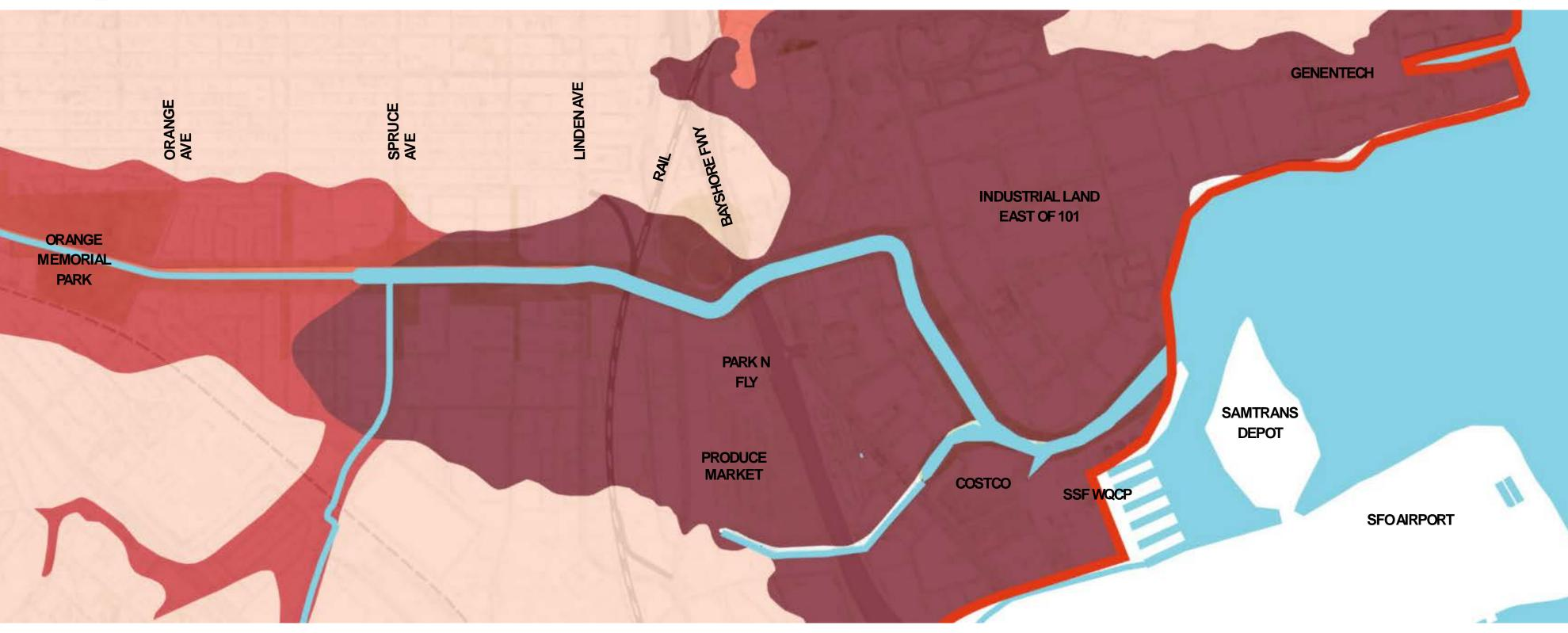
#### ANALYSIS: COLMA CREEK FEMA FLOOD ZONE



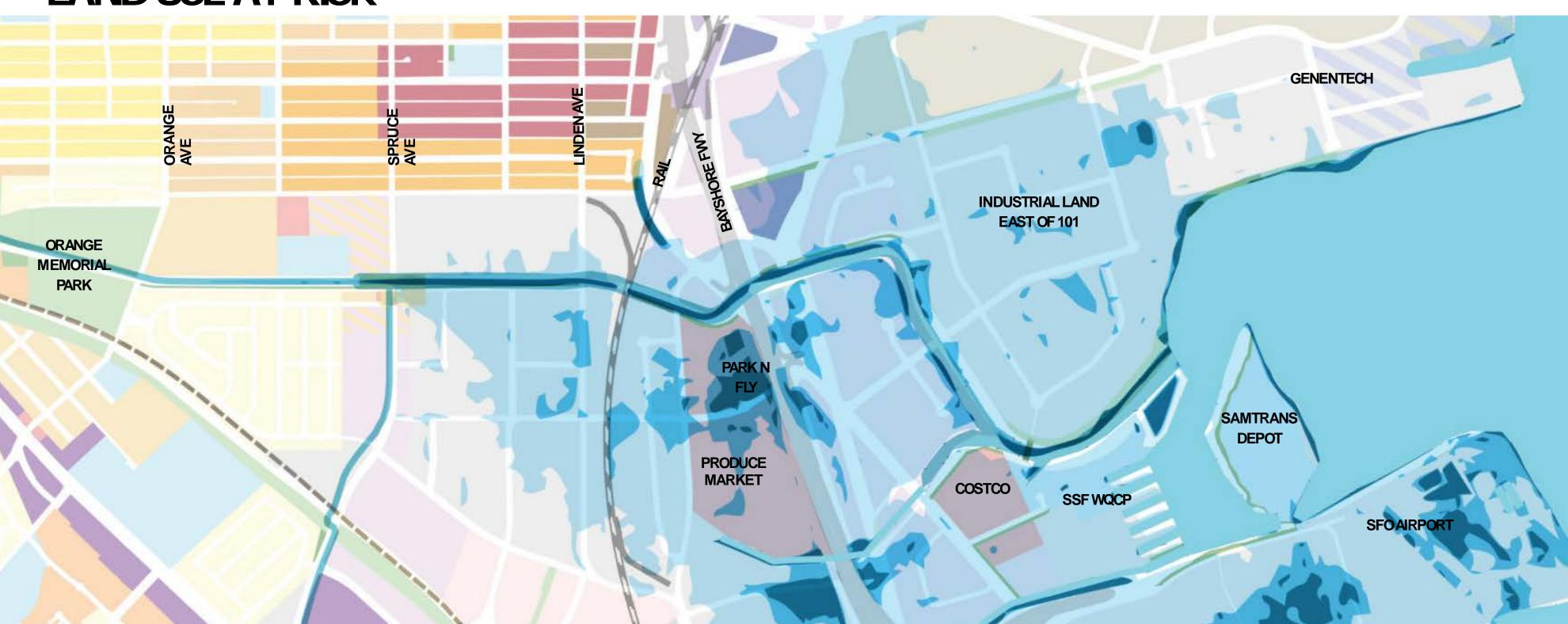
#### ANALYSIS: 60" SEA-LEVEL RISE + 100YR EVENT



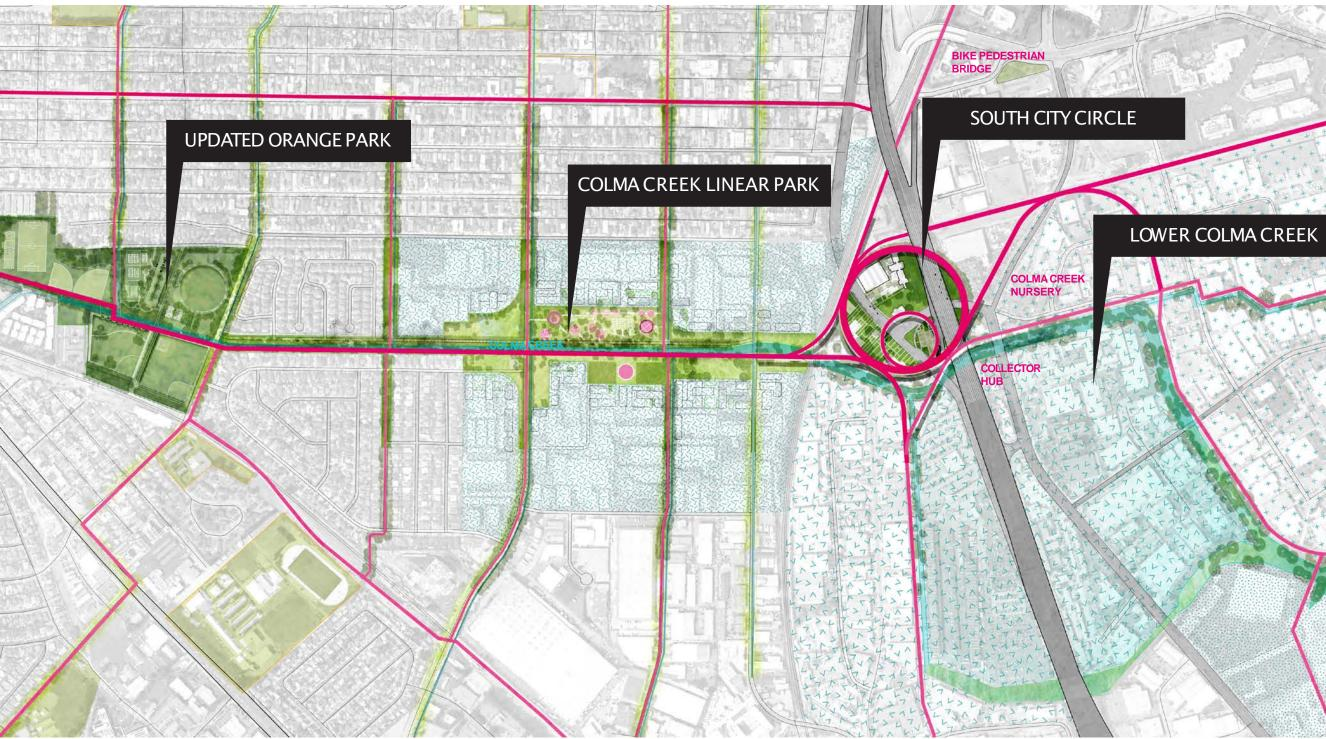
### ANALYSIS: LICUIFACTION HAZARD



#### ANALYSIS - COLMA CREEK: LAND USE AT RISK



#### **COLMA CREEK MASTER PLAN**



#### WETLAND COLLECTOR&LIVING LEVEE

JDFLAT DEVELOPMEN

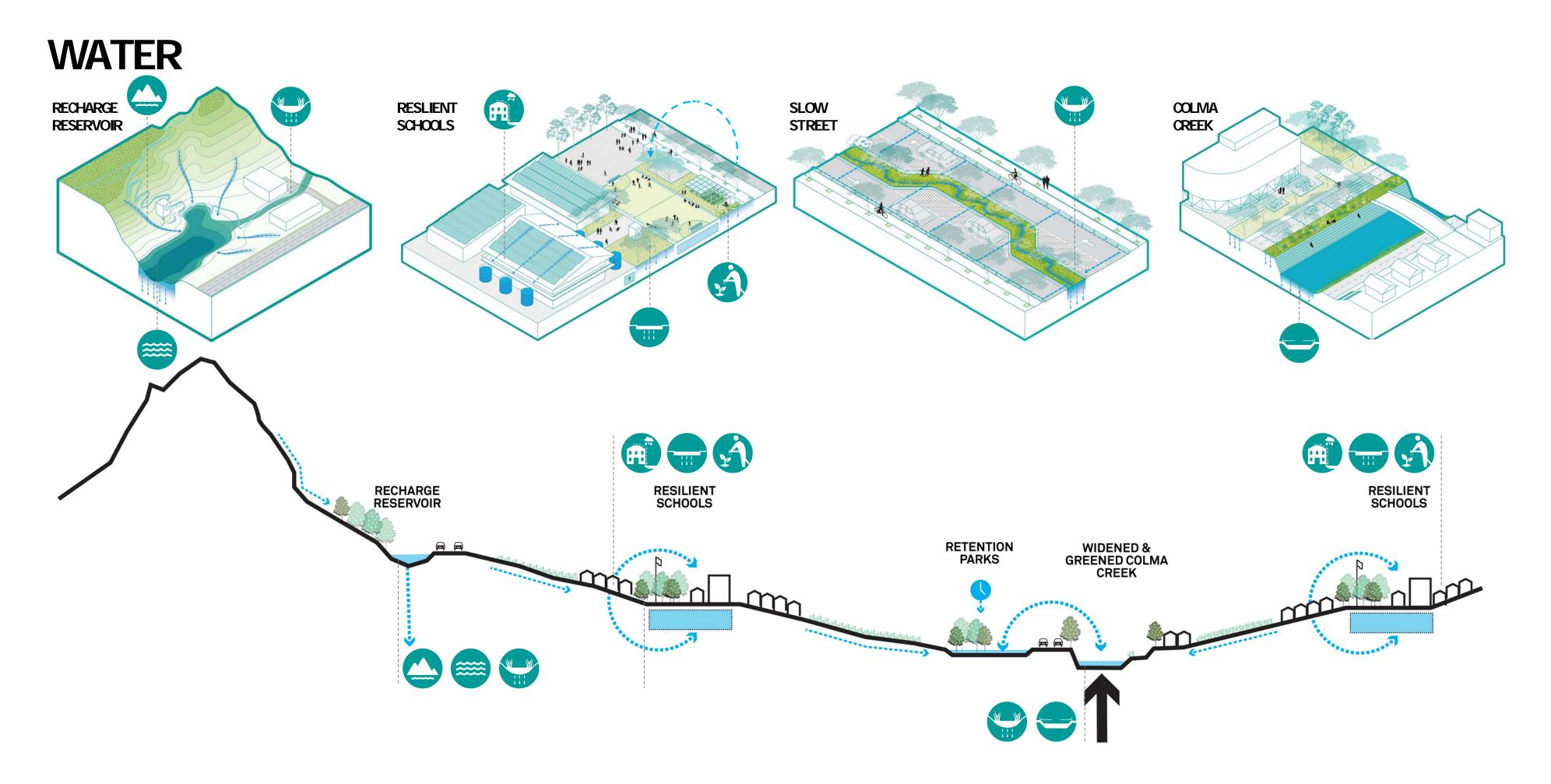
ARSH DEVELOPMENT

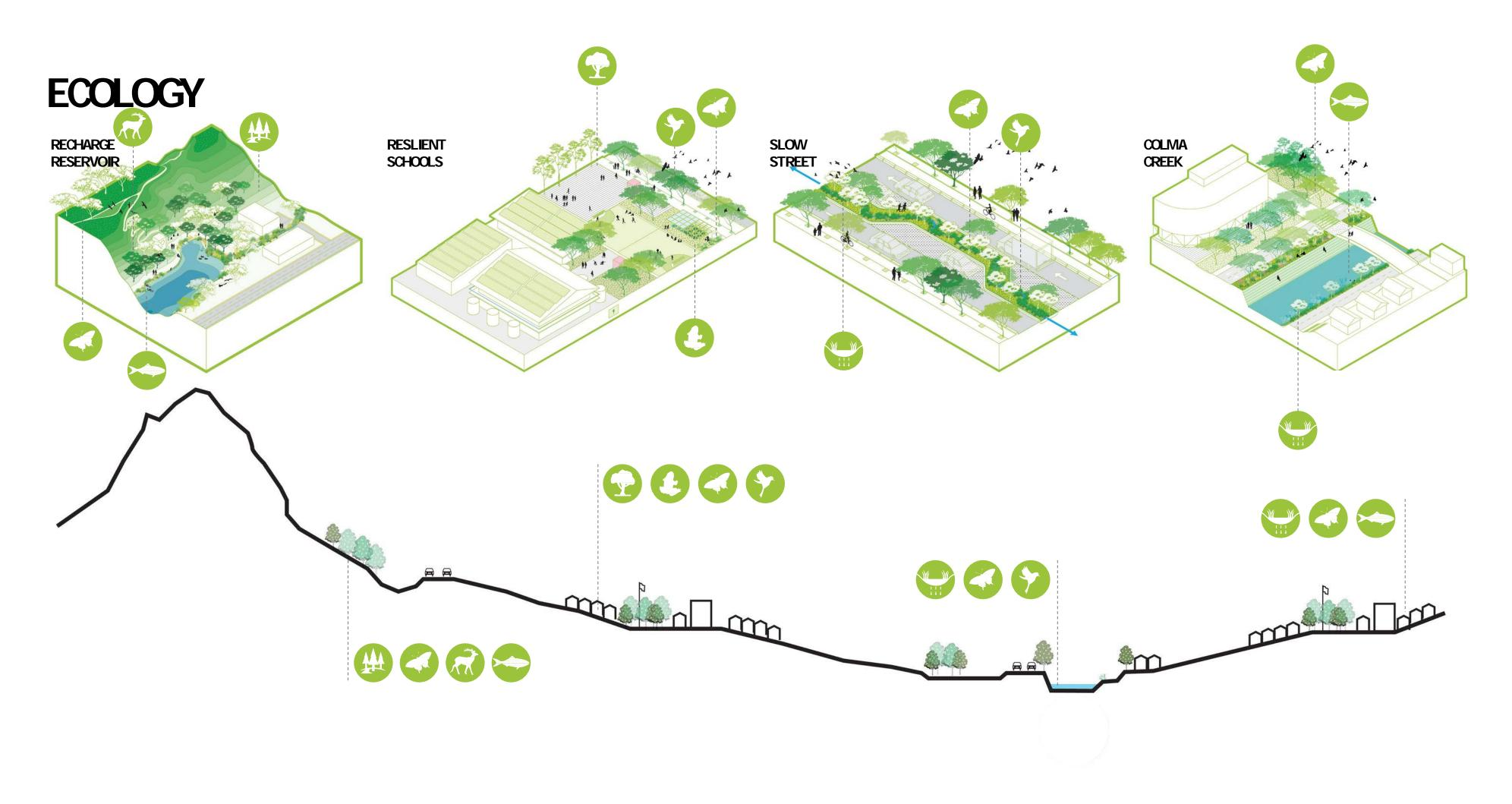
ER SCH

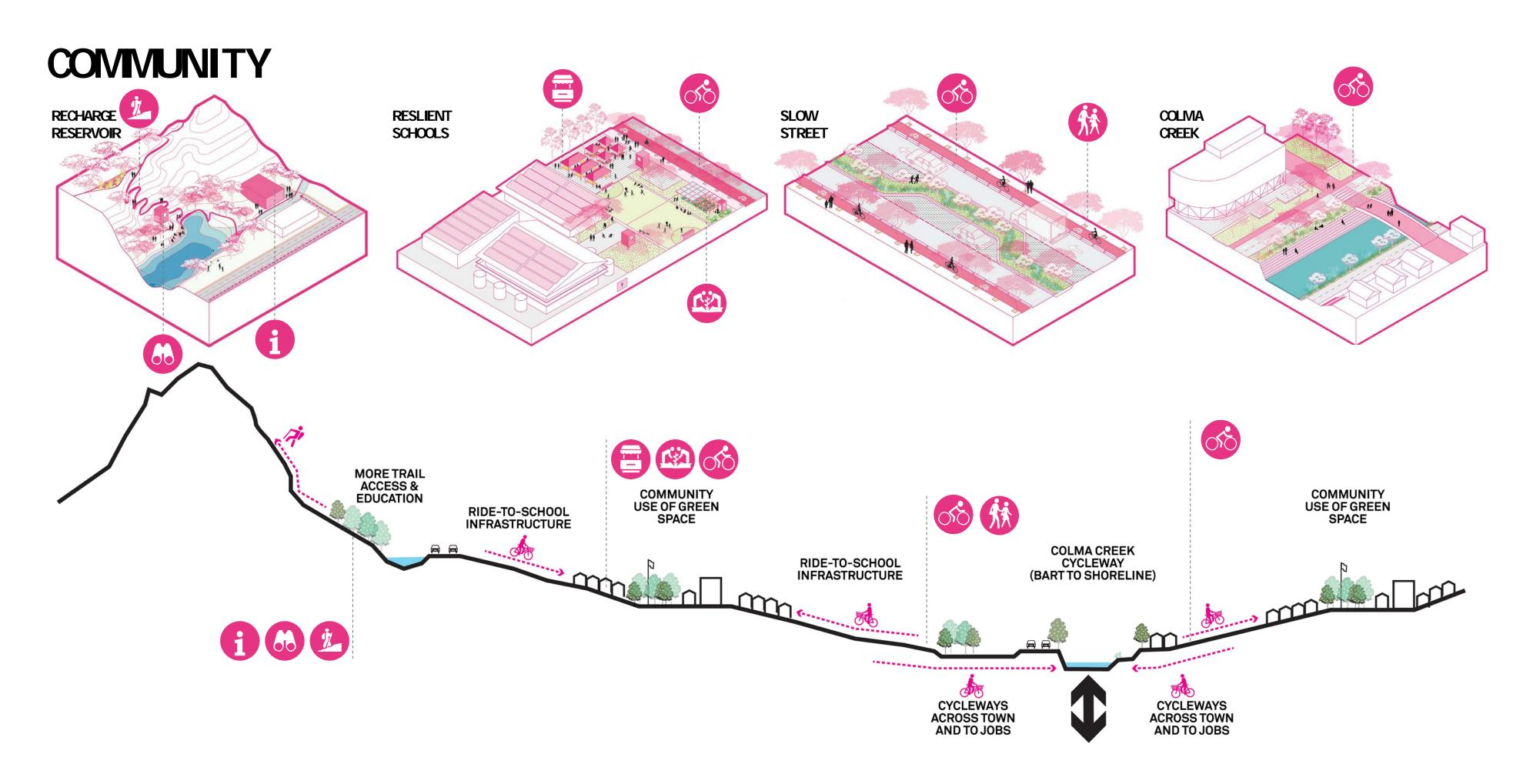
SSF WQCP&ECOWATER PARK

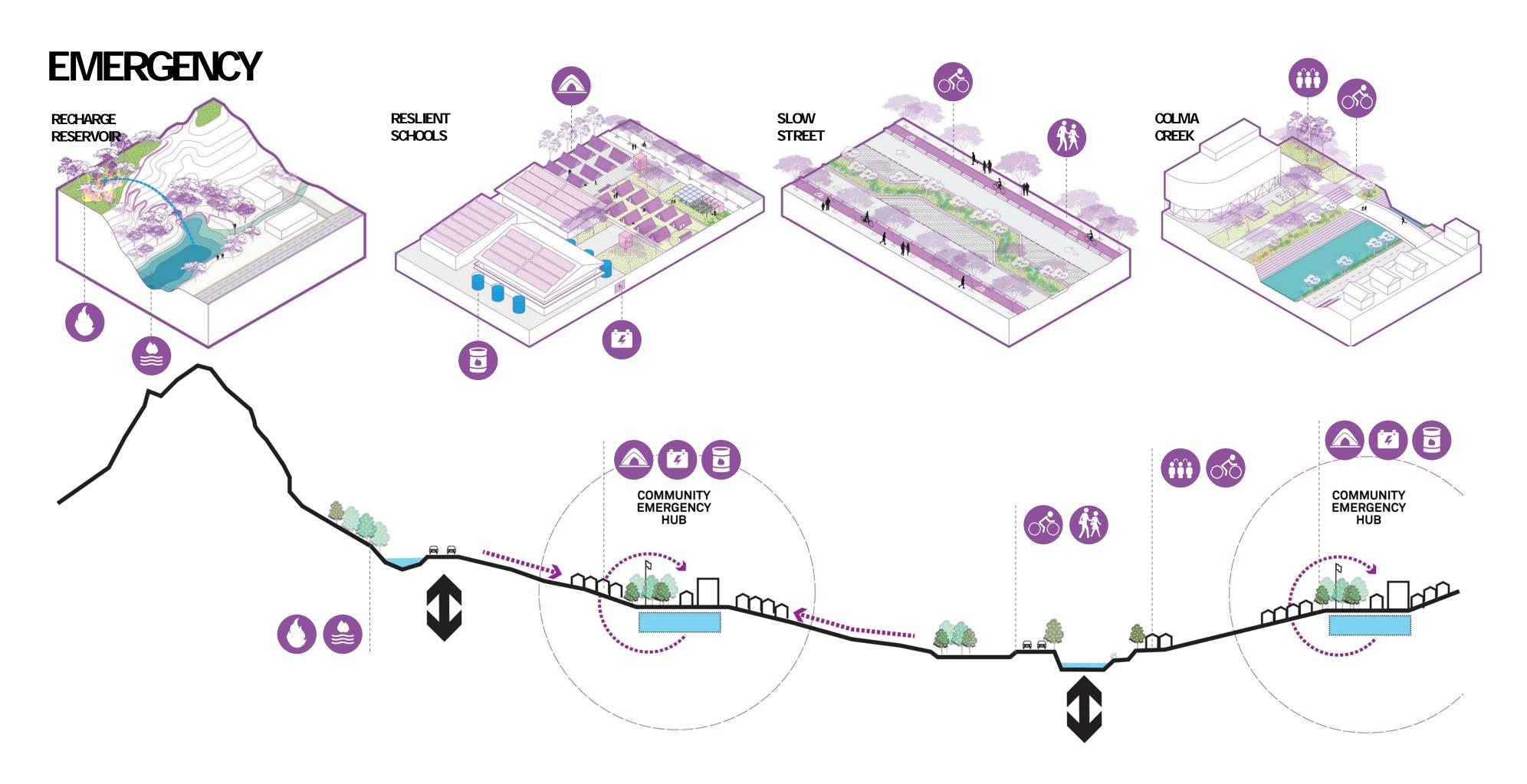
### "COLLECT & CONNECT" RESILIENT SOUTH CITY











#### RESILIENT SOUTH CITY RESILIENT SCHOOL



### RESILIENT SOUTH CITY RECHARGE RESERVOIR



# RESILIENT SOUTHCHY SLOW STREET










#### **COLMA CREEK MASTER PLAN**



#### WETLAND COLLECTOR&LIVING LEVEE

JDFLAT DEVELOPMEN

ARSH DEVELOPMENT

ER SCHO

OOKOL

SSF WQCP&ECOWATER PARK

### "COLLECT & CONNECT" NEW COLMA CREEK & CREEK-SIDE PARKS



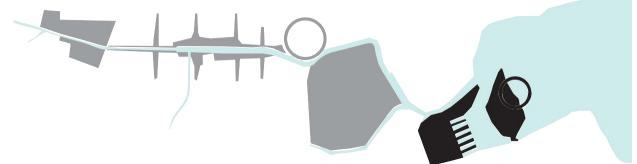
### "COLLECT & CONNECT" SOUTH CITY CIRCLE



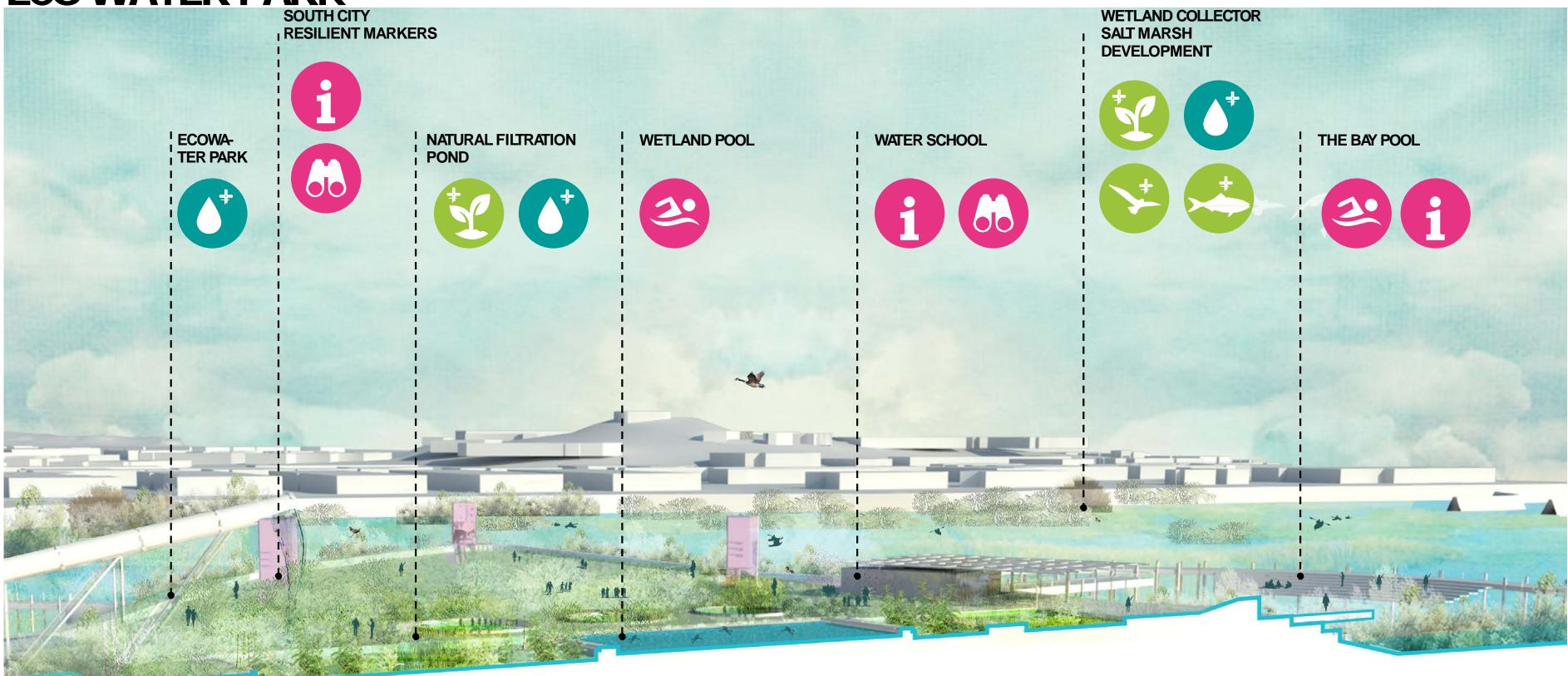


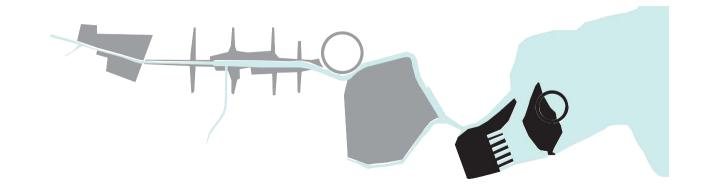
### "COLLECT & CONNECT" ECO WATER PARK





#### "COLLECT & CONNECT" ECO WATER PARK






# THEBAY POOL



### "COLLECT & CONNECT" STORM COLLECTOR





# "COLLECT & CONNECT" VVETLAND COLLECTOR



#### FINANCE PLAN -Funding Innovations

#### a successful funding strategy will combine tried-and-true methods with newer approaches

Below we discuss five innovative funding mechanisms that can help bring South San Francisco closer to its resiliency funding goals.

Fundin g mechanis m	Community Resiliency Facilities District	In Lieu Fee Mitigation and Managed Retreat Finance Policies	Environmental Performance Bonds	Green Bonds	Public-Private Partnerships
Scale	District	District	Project	Project	Project
Purpose	Finance District level SLR and Flooding Infrastructure Investments	Finance manage retreat through densification/development	Finance environmental infrastructure paid entirely through the performance of the asset	Finance infrastructure investments that also provide environmental benefits	Finance infrastructure investments that provide ongoing annual revenue after completion.
What it could fund	Lower Creek Restoration & Public Access SLR 'Living Levee' & Wetland Collector	SLR 'Living Levee' & Wetland Collector	WQCP Upgrades & Eco Water Park SLR 'Living Levee' & Wetland Collector	The Circle Lower Creek Restoration & Public Access WQCP Upgrades & Eco Water Park SLR 'Living Levee' & Wetland Collector Watershed level projects	WQCP Upgrades & Eco Water Park
What it is	Property owners in a FEMA flood zone join together to fund resiliency improvements through lower insurance premiums.	Potential upzoning in certain developments in exchange for buyout assistance toward the buyout and managed retreat of chronically flooded areas.	A bond issued by a municipal agency, utility, transit authority. Bond proceeds go to the issuer in case of a natural disaster.	A bond issued by a private company or public entity designed to fund environmentally beneficial initiatives.	A partnership between a public entity and private investor aimed at the construction of public infrastructure.
How it could fund proposed resiliency project in South San Francisco	Property owners currently participating in the National Flood Insurance Program would instead purchase flood insurance from a a Community Choice Flood Risk Financing pool. Payments above the cost of insurance but below the cost of FEMA insurance would go to resilient infrastructure.	Developers in the surrounding areas would receive density bonuses in exchange for contributing toward a buyout fund. Property owners (residential or commercial) in chronically flooded areas would have the choice of selling their property to the fund. The fund could further fund the retirement of existing building and restoration of wetlands in flooded zones.	Flood prevention infrastructure would reduce insurance premiums for landowners, municipal agencies and transit authorities. A performance bond would bundle up those savings into an investment of infrastructure that prevents flood damage.	A bond issued by a municipal agency, utility, transit authority. Bond proceeds go to the issuer in case of a natural disaster.	A long-term investor, developer or operator of resiliency infrastructure would build, finance and potentially operate an infrastructure project. Investment entity would profit from future bond proceeds, future tolls or a combination of both.
Stakeholders who will benefit	Landowners within the district	Landowners in chronically flooded areas.	Residents protected by resiliency infrastructure.	Residents protected by resiliency infrastructure.	Residents protected by resiliency infrastructure.
Already used in South San Francisco?	New	New	New	New	New
Process required for adoption	If structured as a CFD, 2/3 of property owners must approve	State legislature and/or City Council Approval.	Ballot Measure	Ballot Measure/Board Approval	Request for proposal process and City Council Approval.
Example	San Francisquito Creek JPA	New Jersey Blue Acres Program	Texas Wind insurance Association	Apple's \$1.5 Billion Green Bond	Ontario Place Disraeli Bridges Winnipeg

