Contents

Section 13	City of Los Altos Annex	
13.1 Int	roduction	
13.2 Inte	ernal Planning Process	13-7
13.3 Caj	pability Assessment	
13.3.1	Mitigation Progress	13-14
13.3.2	Staff and Organizational Capabilities	13-16
13.3.3	National Flood Insurance Program	
13.3.4	Resource List:	
13.4 Vu	Inerability Assessment	
13.4.1	Critical Facilities	
13.4.2	Exposure Analysis	
13.5 Mi	tigation Strategy	
13.5.1	Primary Concerns	
13.5.2	Mitigation Actions	
13.6 Pla	n Maintenance	
13.6.1	Monitoring, evaluating, updating the plan	
13.6.2	Point of Contact	
13.7 Cit	y of Los Altos Appendix	
13.7.1	Los Altos Attachment 1: Outreach Materials	
13.7.2	Los Altos Attachment 2: Los Altos Strategies 2010	
13.7.3	Los Altos Attachment 3: Los Altos Exposure Analysis	13-58
Figure 13-1:	Inventory of Soft-First Story Multi-Family Dwellings-City of Los Alto	os13-39
Table 13-1: 1	Hazards of Most Concern	
Table 13-2: 1	Items Readily Available to Respondents	
	Adequate Homeowners Insurance	
	Earthquake Insurance	
	Flood Insurance	
	Property Changes to Reduce Future Damage from Hazards Place of Work in Hazard Areas	
	Key Departments in the City of Los Altos	
10 0.1		10

Table 13-9: Technical Capability Matrix	
Table 13-10: Fiscal Capability Matrix	
Table 13-11: Financing Mechanisms	
Table 13-12: Summary of Ordinances that Support Hazard Mitigation	
Table 13-13: City of Los Altos Critical Facilities	

SECTION 13 CITY OF LOS ALTOS ANNEX

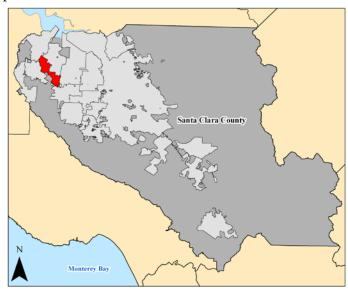
13.1 INTRODUCTION

This City of Los Altos Annex serves as an annex to the Santa Clara County Local Hazard Mitigation Plan which is an annex to the 2010 Association of Bay Area Local Hazard Mitigation Plan, *Taming Natural Disasters*. Pursuant to the Disaster Mitigation Act of 2000, a signed adoption resolution confirms the City Council adopted this annex.

The City of Los Altos has not previously prepared a local hazard mitigation plan pursuant to the Disaster Mitigation Act of 2000, therefore this is not an update, and should be reviewed as a new plan.

The City of Los Altos is a small city located in the northwestern region of Santa Clara County, California. The City has a population of 28,976 people, based on the 2010 census. Los Altos strives to maintain a semi-rural atmosphere with a

minimum lot size for most residential housing at one-quarter of an acre. The civic center sits in the middle of an orchard, a remnant of those that once covered the area. Many Los Altos homes draw a price of \$2 million and higher, putting the city (along with neighboring Los Altos Hills, with which it shares ZIP codes) at numbers 24 and 28 on Forbes'



"Most Expensive ZIP Codes in America" list in 2007.

Los Altos is near the San Andreas Fault and subject to earthquakes.

- 1906 San Francisco Earthquake Although Los Altos was hit extremely hard (VIII on the intensity level), the main local effort was to help rebuild nearby Santa Cruz, which was nearly destroyed.
- 1989 On October 17, Los Altos experienced the Loma Prieta earthquake, but avoided major damage. Los Altos and its churches combined efforts to clean up hard-hit areas such as Watsonville and Santa Cruz.

This page intentionally left blank.

RESOLUTION NO. 2012-11

A RESOLUTION OF THE CITY COUNCIL OF THE CITY OF LOS ALTOS APPROVING THE CITY OF LOS ALTOS ANNEX TO THE SANTA CLARA COUNTY ANNEX TO THE ASSOCIATION OF BAY AREA GOVERNMENTS LOCAL HAZARD MITIGATION PLAN "TAMING NATURAL DISASTERS"

WHEREAS, the Bay Area is subject to various earthquake-related hazards such as ground shaking, liquefaction, land sliding, fault surface rupture and tsunamis; and

WHEREAS, the Bay Area is subject to various weather-related hazards including wildfires, floods and landslides; and

WHEREAS, the City of Los Altos knows that disasters do not recognize city, county, or special district boundaries; and

WHEREAS, the City of Los Altos seeks to maintain and enhance both a disaster-resistant city and region by reducing the potential loss of life, property damage and environmental degradation from natural disasters, while accelerating economic recovery from the disasters; and

WHEREAS, the City of Los Altos is committed to increasing the disaster resistance of infrastructure, health, housing, economy, government services, education, environment and land use systems in the city, as well as in the Bay Area as a whole; and

WHEREAS, the Federal Disaster Mitigation Act of 2000 requires all cities, counties and special districts to have adopted a Local Hazard Mitigation Plan to receive disaster mitigation funding; and

WHEREAS, the Association of Bay Area Governments has approved and adopted the report, "Taming Natural Disasters," as the multi-jurisdictional Local Hazard Mitigation Plan for the San Francisco Bay Area.

NOW THEREFORE, BE IT RESOLVED, that the City Council of the City of Los Altos hereby adopts, with its local Annex, this multi-jurisdictional plan as its Local Hazard Mitigation Plan.

I HEREBY CERTIFY that the foregoing is a true and correct copy of a Resolution passed and adopted by the City Council of the City of Los Altos at a meeting thereof on the 22nd day of May, 2012 by the following vote:

AYES:	CASAS, FISHPAW, PACKARD, SATTERLEE, CARPENTER
NOES:	NONE
ABSENT:	NONE
ABSTAIN:	NONE

Valorie Cook Carpenter, MAYOR

Attest:

Ion Maginot, DEP CLERK

Resolution No. 2012-11

CERTLELED AS A T

Page 1

This page intentionally left blank.

13.2 INTERNAL PLANNING PROCESS

The City of Los Altos participated in the regional planning process coordinated by ABAG and the local planning process coordinated by Santa Clara County OES, as noted in Section 3 of this plan. Matthew Hartley, Sergeant, served as the City's representative and lead for completing this annex. Andy Galea, Captain, participated in Local Planning Team meetings #1 and #2, and assisted Mr. Hartley in facilitating the City's public outreach for the online survey, performing internal reviews and collaborating in order to provide all of the required information for development of this annex. Matt Hartley participated in Local Planning Team meeting #3, coordinated internal reviews of the draft annex, distribution of the review draft, and adoption of the conditionally approved annex.

Contact information: Sergeant Paul Arguelles, parguelles@losaltosca.gov, 650-947-2663

The City of Los Altos' internal planning team included the following individuals:

Tuck Younis, Chief of Police Andy Galea, Police Captain Matthew W. Hartley, Police Sergeant Paul Arguelles, Police Sergeant Brian J. McCarthy, Maintenance Services Manager David Kornfield, Planning Services Manager Kirk Ballard, Building Official

Public Outreach

The City of Los Altos notified residents and businesses of the hazard mitigation planning process by distributing promotional announcements regarding the public opportunity to respond to the online survey discussed in Section 3.2.6 in the County Annex. A copy of the survey is included in County Attachment 7: Survey Outreach Materials, found in Section 9.7. The following media was utilized:

- City Website (www.ci.los-altos.ca.us/)
- Los Altos Town Crier newspaper

Copies of these outreach announcements are included in Section 13.7, Los Altos Attachment 1: Outreach Materials.

Survey Results

On November 1, 2010, the Local Planning Team released an online survey to solicit public input regarding concerns for hazard risk. The Local Planning Team also used this survey to gauge the level of public preparedness for emergencies. The survey responses received from the City of Los Altos residents are summarized below:

- 1. 13 out of 541 survey respondents were from the City of Los Altos.
- 2. Respondents were asked which five hazards, out of the 31 hazards the LPT identified, are of most concern to their neighborhood or home. Below are responses from the City of Los Altos (in order of most responses):

Hazard	Number of Responses
Earthquake: Ground Shaking	10
Infrastructure: Water System Disruption (no potable water)	10
Infrastructure: Electrical System Disruption (no power)	8
Infrastructure: Telecommunication System Disruption (no phone / cell service)	5
Infrastructure: Transportation Disruption (blocked roads / failed bridges)	4
Disease and Outbreak	3
Earthquake: Surface Rupture	3
Flood	3
Infrastructure: Energy System Disruption (no gas)	3
Infrastructure: Wastewater System Disruption (sewer backup)	3
Additional Hazard *	3
Hazardous Materials Spills (chemical/biological)	2
Wildfire	2
Wind (high winds)	2
Agricultural Pests and Diseases	1
Dam Failure	1
Drought	1
Bay Area Silting	0
Delta Levee Failure	0
Earthquake: Landslides	0
Earthquake: Liquefaction	0
Expansive Soils	0
Freeze	0
Hailstorm	0
Heat (extreme heat)	0
Land Subsidence (soil compaction due to subsurface water removal)	0
Landslide and Debris flow	0
Solar Storm	0
Thunder/Lightning Storms	0
Tornado	0
Tsunami	0
Volcano	0

Table 13-1: H	Hazards of Most	Concern
---------------	-----------------	---------

* Respondents noted the following additional hazards: personal and property safety if police protection is not available and downed power lines

3. Respondents were asked if a severe hazard event occurred today, such that all services were cut off from their home and they were unable to leave or access a store for 72 hours, which items they would have readily available. Below is a summary of responses from the City of Los Altos respondents:

Item that is Readily Available	Responses
Blanket(s)	11
Flashlight (with batteries)	11
Canned/Non-perishable Foods (ready to eat)	11
First Aid Kit	10
Portable AM/FM Radio (solar powered, hand crank, or batteries)	10
Potable Water (3 gallons per person)	9
Cash	8
Extra Medications	8
What else do you have in your emergency kit? *	7
Handheld "Walkie-Talkie" Radios (with batteries)	3
Important Family Photos/Documentation in a water and fire proof container	3

Table 13-2: Items Readily Available to Respondents

* Respondents noted the following additional items in their emergency kits: hand warmers, portable toilet and toilet paper, propane stove, tarps, sleeping bags, outdoor clothes, shoes, ID, keys, cell phone, whistle, water bottle, 2-story chain ladder, tent, shovels, tools, garbage bags, lantern, fuel, extra batteries, mountain bikes, government emergency preparedness publications, vital records PortaVault system, pet food

4. Respondents were asked if they were familiar with the special needs of their neighbors in the event of a disaster situation.

- 8, or **61.5%** of respondents, answered that they **are not** familiar with the special needs of their neighbors.
- 5, or **38.5%** of respondents, answered that they **are** familiar with the special needs of their neighbors.

5. Respondents were asked if they are trained members of their Community Emergency Response Team (CERT) *The City of Los Altos no longer provides CERT training.

- 7, or **53.8%** of respondents indicated that they are part of CERT.
- 6, or **46.2%** of respondents, indicated that they are not part of CERT, but would like to learn more about CERT.

• None of the respondents indicated that they are not part of CERT and are not interested in being a trained CERT member.

Respondents were asked to share why they are a trained CERT member, or why they are not part of CERT. The received responses are listed below:

- As a current Los Altos Councilwoman, I thought it was important to get CERT training
- The City of Los Altos is not offering the program
- We are elderly and our activities have been limited by illness during the last several months. But we hope at least one of us can attend classes if possible in 2011.
- Yes, but need a refresher
- Trained in CERT by Los Altos Police. Wanted to be better prepared to help my family and neighbors in case of an emergency. Would also like to become a HAM operator.
- I am a trained animal disaster responder with the Humane Society. To become more familiar with local emergency response procedures, I completed CERT training in Mountain View in 2008.

6. Respondents were asked what is the most important thing local government can do to help communities be more prepared for a disaster. The following summarizes the 11 responses received:

- More CERT training along with refresher sessions
- Ensure personal and property protection against crime during and after a major disaster
- Institute automatic email, text messages, and phone calls in an emergency (Emergency Communication)
- Promote awareness
- Citizen training and outreach
- Emergency Preparedness information
- Develop community response teams
- Fuel backup

7. Respondents were asked if they live in an apartment building or home with a living space above a garage or parking area.

- 7 or **58.3%** of respondents indicated that they **do not** live in an apartment or home with living space above a garage or parking area.
- 5, or **41.7%** of respondents, indicated that they **do** live in an apartment building or home with living space above a garage or parking area.
- One respondent skipped this question.

Those respondents who indicated that they do live in an apartment building or home with living space above the garage or parking area were asked to describe their level of concern for the building to collapse in a large earthquake event. 2 respondents indicated that they have "Moderate Concern", while 2 respondents indicated that they have "No Concern".

8. Respondents who are homeowners were asked if they have adequate homeowners insurance to cover the hazards that could impact their home. Below is a summary of responses:

Table 13-3: Adequate Homeowners Insurance

Answer	Responses
Yes, my insurance coverage should be adequate	8
No, I don't believe my insurance coverage would be adequate for a major disaster	1
Unsure	1
I do not have an insurance policy	0
Not applicable, I rent my current residence	0

9. Respondents were asked if they have earthquake insurance. Below is a summary of responses:

Table 13-4: Earthquake Insurance

Answer	Responses
Yes, I own my home and have earthquake insurance.	2
Yes, I rent my home and have earthquake insurance.	0
No, but I am interested in reviewing earthquake insurance options.	3
No, earthquake insurance is too expensive.	7
No, I do not need earthquake insurance.	0

10. Respondents were asked if they have flood insurance. Below is a summary of responses:

Table 13-5: Flood Insurance

Answer	Responses
Yes, I own my home and have flood insurance.	1
Yes, I rent my home and have flood insurance.	0
No, but I am interested in reviewing flood insurance options.	1
No, I do not need flood insurance	10

11. Respondents indicated the following as additional insurance listed for their home or property:

- Standard home insurance plus a rider for water damage in basement
- Liability
- Condominium owner's insurance for personal possessions and interior decor

12. Respondents were asked what they are doing to their property or within their home to reduce future damage from the hazards identified above. Below is a summary of responses:

Table 13-6: Property Changes to Reduce Future Damage from Hazards

Property Mitigation	Responses
Seismic retrofit of the structure and/or foundation	3
Roof retrofit using fire resistant material	3
Other *	2
Installed backflow prevention devices	2
Defensible space landscaping (clear vegetation around house to reduce wildfire risk)	1
Strengthened Openings (to reduce high hazard wind risk)	1
House elevation or first floor modification to prevent flood damage	1

*The responses to "Other" were: "Monitored security system and natural gas powered generator" and "Our HOA meets regularly to discuss such issues and solve any problems."

13. Respondents were asked if they work in Santa Clara County.

- 7, or **58.3%** of respondents, indicated that they **do** work in Santa Clara County.
- 5, or 41.7% of respondents, indicated that they do not work in Santa Clara County.

14. Respondents were asked if their place of work is in an area susceptible to natural hazards. Below is a list of natural hazards and responses from survey respondents:

Table 13-7: Place of Work in Hazard Areas

Natural Hazard	Response
Earthquake fault zone	7
Other *	3
High-risk flood zone	2
I don't know	1
Liquefaction zone	1
Landslide Risk Area	0
Wildland Urban Interface (wildfire risk area)	0

* The response to "other" was: tsunami

15. Respondents were asked if their employer has a plan for disaster recovery in place.

- 7, or **87.5%** of respondents, indicated that their employer does have a disaster recovery plan in place.
- 1, or **12.5%** of respondents, indicated that their employer does not have a disaster recovery plan in place.
- 5 respondents skipped this question.

16. Respondents were asked if their employer has a workforce communications plan to implement following a disaster so they may contact their employees.

- 5, or **62.5%** of respondents indicated that their employer does have a workforce communications plan.
- 1, or **12.5%** of respondents indicated that their employer does not have a workforce communications plan.
- 2, or **25%** of respondents indicated that they are unsure if their employer has a workforce communications plan.
- 5 respondents skipped this question.

17. Respondents were asked to list any studies that they are aware of being conducted within their community or the county regarding the risk to future hazard events. 3 respondents replied to this question. These answers are summarized below. 10 respondents skipped this question.

- Articles about CERT in local newspaper
- SCC, SCVWD, the USGS, the SFPUC, and the WRCB Division of Dams have done studies on potential local hazard events.

18. Respondents were asked what recommendations they have for Santa Clara County and the incorporated cities to improve identification, prioritization, and implementation of actions intended to reduce future damage and increase resiliency. The following recommendations were received:

- Develop a list of priorities in the event of a major disaster
- Help the injured get professional care
- Have emergency shelters, safe water, and food in place
- Protect people and property from crime
- Restore infrastructure
- Move power utilities underground
- Make sure CalWater has an adequate emergency response plan

19. Respondents were asked to recommend any companies or local associations that should be involved in the Santa Clara County hazard mitigation planning process. The recommended organizations are listed below and were given the opportunity to review the draft plan as noted in the following section.

- Los Altos Chamber of Commerce
- CalWater
- San Jose Water Company

20. Respondents were asked if they would like to review and comment on a draft of their jurisdictions annex to the Multi-Jurisdictional Multi-Hazard Mitigation Plan.

• 5, or **55.6%** of respondents said they would like to review and comment on the draft plan.

- 4, or **44.4%** of respondents said they would not like to review and comment on the plan draft.
- 4 respondents skipped this question.

Five respondents who said they would like to review and comment on the draft plan included their contact information and were given the opportunity to review the draft plan as noted in the following section.

21. Respondents were asked to provide any additional comments/suggestions/questions. The responses are summarized below:

- I think the possibility of crime against people and property in the event of a major disaster is not reflected in this survey but will likely occur. I urge SCC and cities to plan for this as well as the other hazards listed in question 3.
- Los Altos needs street lights. If there were an emergency at night and residents needed to evacuate, the disaster would be exacerbated by the lack of lighting on the major roads in Los Altos.
- I would like to see the Los Altos disaster plan specifically address animal-related issues. It would help if the Los Altos CERT training, the City website, etc. could communicate the importance of planning for animals.

Review Opportunities

A review draft of this plan was submitted to Cal EMA on March 25, 2011 and subsequently forwarded to FEMA for review and comment regarding compliance with the Disaster Mitigation Act of 2000. In April 2011, the City of Los Altos initiated a public review period. The review draft was available for public review on the websites of the Santa Clara County Office of Emergency Services and the Association of Bay Area Governments. Additionally, the City of Los Altos issued a press release and posted the review draft on the City's website to encourage public review. An email notice was sent to key stakeholders and interested residents to make them aware of the public review period. No comments were received on the review draft.

Copies of the outreach materials are included in Section 13.7, Los Altos Attachment 1: Outreach Materials.

13.3 CAPABILITY ASSESSMENT

13.3.1 Mitigation Progress

13.3.1.1 Strategy Rankings

The City of Los Altos participated in ABAG's revision of the regional strategies for development of this annex. Appendix G of Taming Natural Hazards presents a summary list of mitigation strategies with regional priorities and the hazards mitigated.

The City ranked those strategies in a spreadsheet provided by ABAG using the following scale: Existing Program Existing Program, Underfunded Very High – Unofficial Program – Becomes Official on Plan Adoption, No Funding Needed High – Actively Looking for Funding Moderate Under Study Not Applicable, Not Appropriate, or Not Cost Effective Not Yet Considered

Results of this ranking may be viewed online

at <u>http://www.abag.ca.gov/bayarea/eqmaps/mitigation/strategy.html</u>. A summary of these rankings is presented in Los Altos Attachment 2: Los Altos Strategies 2010, in Section 13.7.

The countywide Local Planning Team reviewed the priorities as ranked by the participating Santa Clara County jurisdictions to determine the operational area goals and objectives. The City of Los Altos is primarily concerned with potential impacts from Stevens Creek Dam failing and unmapped faults under Foothill College. Wildfire and riverine flooding are the other two main hazards of concern. The concern for wildfire is related to the neighboring jurisdiction of Los Altos Hills where residences are located in the wildland urban interface. The City has a good floodplain management ordinance to mitigate risk to riverine flooding. New mitigation actions the City of Los Altos has identified are discussed in Section 13.5.

13.3.1.2 Completed projects

The City of Los Altos has ensured there are no remaining unreinforced masonry buildings within the City. All structures have been seismically retrofitted.

The Building Official has required more restrictive fire sprinklers regulations through the adoption of the 2007 California Code of Regulations. Amendments include required fire suppression systems to be installed in all new buildings and substantial addition/remodels, both for commercial and residential buildings since 3/1/08.

The Building Official has required more restrictive code regulations for lateral and uplift braced wall designs. These were amended back in the 1994 California Building Code. The Building Official has continued these more restrictive regulations for Los Altos as modified again in the 2010 adoption of the California Code of Regulations effective 01/01/11.

The Building Official has required more restrictive code regulations with regard to the 2010 California Plumbing Code. State Architect approved Earthquake Actuated Gas Shut off Valves are required on all new, replaced, repaired, and relocated gas meters.

Seismic Retrofit plans are available to the public for no cost through the Building Official. These plans facilitate retrofitting existing wood framed buildings without having the associated costs of hiring a California Licensed Engineer or Architect.

13.3.1.3 Current projects

The City is currently trying to incorporate liquefaction concerns into the building process. A revised Civic Center Master Plan to replace all government buildings is presently under consideration.

When the funding is available, the Building Official would like to allow grant monies for owners of soft story buildings (this law is in the making similar to URM requirements in the 1990's). In addition, they would like to inspect structures owned by the City of Los Altos for possible seismic retrofit and/or replacements. Los Altos believes that the City Engineering Division/Public Works should take the lead on this subject. This is listed as a mitigation action in Section 13.5.

13.3.2 Staff and Organizational Capabilities

13.3.2.1 Departmental Responsibilities

The City of Los Altos operates several departments with capabilities for implementing hazard mitigation strategies. These departments and their roles and responsibilities are summarized in the following table.

Table 13-8: Key Departments in the City of Los Altos

Key Departments in the City of Los Altos

Departments

Public Safety (Police and Fire) Personal Emergency Preparedness (PEP)

The mission of PEP is to harness the power of every individual through education, training, and volunteer service to make communities safer, stronger, and better prepared to respond to the threats of terrorism, crime, public health issues and disasters of all kinds.

Community Development Department

The Community Development Department works to promote the orderly development of the community while preserving and enhancing the City's appearance and its distinct character. The Department also ensures that all projects within the City, both public and private, are constructed and maintained in a safe and legal environment. The Community Development Department is divided into three divisions.

o Planning Division

The Planning Division is responsible for the development and administration of programs to guide the physical development of Los Altos, utilizing the General Plan, a variety of neighborhood Specific Plans and the City's Zoning Ordinance for policy guidance. The Division provides design and environmental review of development proposals and general public information services. The Division provides staffing to the Architecture and Site Review Committee, the Board of Adjustments, the Planning Commission, the Historical Commission, and the City Council with analyses and recommendations on development applications. Planning staff also works with the Code Enforcement Officer when necessary to document and correct building violations.

o Building Division

The Building Division is responsible for performing architectural and structural plan checks, scheduling and performing building inspections and providing general customer information services. The Division is responsible for administering the Uniform Building Codes and other applicable development regulations. Building staff also works with the Code Enforcement Officer when necessary to document and correct building violations.

• Engineering Division

The Public Works Department is responsible for the development and maintenance of the City's parks, buildings, bridges, streets, traffic signals, and wastewater/storm drain collection systems, as well as administration of the solid waste collection and recycling contract service. The Department is divided into two divisions, Engineering and Maintenance.

The Engineering Division oversees the City's long-range capital improvement program and provides all engineering, bidding and construction administration for City infrastructure. The Engineering Division also provides traffic-engineering services including administration of - the Neighborhood Traffic Management Program.

The Maintenance Division oversees the contracts for street sweeping and performs maintenance of the sanitary sewer collection system, storm drain system, parks, trees, and streets throughout the City.

With a clear hazard mitigation strategy, as outlined in this Local Hazard Mitigation Plan, the City's departments are able to implement their ongoing policies and programs with consideration of the identified hazard risks. In addition, these departments become aware of priority mitigation actions and can offer resources (financial or staffing) to assist with the implementation of those actions.

13.3.2.2 Technical Capability

For a successful mitigation program, it is necessary to have a diverse breadth of staff and technical capabilities. Planners, engineers, building inspectors, emergency managers, floodplain managers, people familiar with Geographic Information Systems (GIS), and grant writers are all essential to implementing mitigation actions. The following table summarizes the staffing capabilities available within the City of Los Altos.

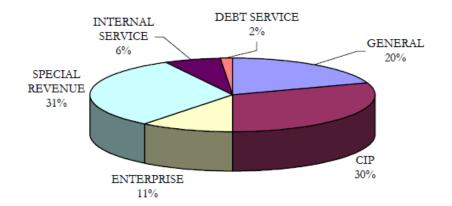
Technical Capability Matrix		
Land Use Planners	Planning Division	
Emergency manager	Administration and Public Safety	
Civil or Building Engineers	Engineering Division	
Floodplain manager	Engineering and Planning Divisions	
Staff knowledgeable about	Public Safety, Engineering and	
hazards	Planning Division	
GIS staff	Engineering and Planning	
	Divisions	
Grant writers	Engineering Division	

Table 13-9: Technical Capability Matrix

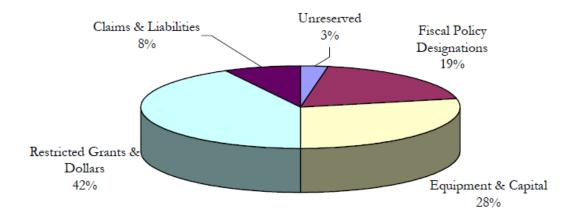
13.3.2.3 Fiscal Capability

The following pie charts and tables summarize Los Altos' fiscal capabilities in terms of the City's financial resources and allocated spending (2011 data).

FUND BALANCE BY CATEGORY









Fi	Fiscal Capability Matrix								
	Total General Fund (Beginning Balance)	Total Capital Improvement Funds	Total Enterprise Funds	Total Special Revenue Funds	Total Internal Service Funds	Total Debt Service Funds	Total Budget		
	7,280,340	4,073,583	2,878,107	8,686,810	1,700,032	415,063	22,914,822		

]	Financing Mechanisms								
	Taxes	Recreation Fees	Interest and Rent	Planning and Building	Franchise Fees	Police Fees	Other Fees	Total	
	19,769,710	1,939,240	458,000	2,243,000	1,168,120	95,650	1,612,190	27,745,970	

 Table 13-11: Financing Mechanisms

13.3.2.4 Policy or Program Capability

The City of Los Altos has several plans and ordinances in place which provide ample opportunities for implementing the hazard mitigation strategy outlined in this plan.

13.3.2.4.1 Summary of Plans that Support Hazard Mitigation

Emergency Operations Plan

The purpose of Los Altos' Emergency Operations Plan (EOP) is to protect the safety and welfare of the citizens, as well as all employees and visitors in the City of Los Altos. The EOP is divided into four sections. The first section is the Basic Plan. The Basic Plan addresses the City's responsibilities in emergencies associated with natural disaster, human-caused emergencies and technological incidents. It provides a framework for coordination of response and recovery efforts within the City and with local, State, and federal agencies as well as volunteer organizations. The Plan establishes an emergency organization to direct and control operations during a period of emergency by assigning responsibilities to specific personnel. In short, the Basic Plan

- Conforms to the State mandated Standardized Emergency Management System (SEMS), the National Incident Management System (NIMS), and effectively structures emergency response at all levels in compliance with the Incident Command System (ICS).
- Establishes response policies and procedures, providing the City with clear guidance for planning purposes.
- Describes and details procedural steps necessary to protect lives and property.
- Outlines coordination requirements.
- Provides a basis for unified training and response exercises to ensure compliance.

The Basic Plan indicates that there are four emergency phases: Mitigation, Preparedness, Response, and Recovery. During the mitigation phase, actions are taken to strengthen facilities to reduce the potential damage to structures and/or their contents. The Plan states that mitigation can create a safer environment that will result in lower response costs and fewer casualties. The preparedness phase involves emergency personnel reviewing the EOP, standard operating procedures, and checklists before the upcoming emergency. The response phase is broken into three categories: pre-impact,

immediate impact, and sustained. Pre-impact involves activating warning systems and the EOC and possibly evacuating residents. During immediate impact, emphasis is placed on saving lives, controlling the situation, and minimizing the effects of the disaster. Under the sustained category, assistance is provided to victims of the disaster and efforts are made to reduce secondary damage. Lastly, the recovery phase involves taking all actions necessary to restore the area to pre-event conditions or better. Mitigation for future hazards is an important part in the recovery phase.

The Hazard Vulnerability Assessment and Risk Analysis section of the Basic Plan identifies the hazards that threaten the City. Natural hazards include earthquakes, floods, wildland fires, landslides, and extreme weather and storms. Man-made hazard include hazardous materials, major vehicle accidents, dam failure, airplane crash, civil disturbance, and terrorism. This section of the EOP includes a hazard matrix that outlines each of the identified hazards, their likelihood of occurrence, and their severity. The location of these hazards in Los Altos is described in this section. Mitigation actions are also indicated in the Hazard Vulnerability Assessment and Risk Analysis section. To mitigate earthquakes, the City will continue to promote earthquake preparedness in the community through its Emergency Preparedness Plan and exercises coordinated through the City's Emergency Manager. Flood mitigation includes the City's participation in the National Flood Insurance Program. The City will further reduce the potential for flood hazard damage by implementing the adopted flood hazard area regulations for FEMA designated floodways, mudflow prone areas, and flood-related erosion prone areas. To prevent fire damages, the City will coordinate with the Santa Clara County Fire Department to implement fire hazard education and fire protection programs. The City will also ensure that construction is consistent with the current Uniform Fire Code and that water pressure is adequate for firefighting purposes. To mitigate hazardous waste incidents, generators and users in the City are required to comply with federal, state, and county regulations. The Hazardous Materials Compliance Division of the County Environmental Health Services Department ensures compliance and reporting in accordance with the Santa Clara County Hazardous Waste Management Plan.

A main objective of the EOP is to define the City's Emergency Operations Center (EOC), explain its role for emergency response, indicate when the EOC should become active during an emergency, and set guidelines for the EOC's response to specific emergencies. Section 2 of this EOP is dedicated to describing the role and responsibility of the EOC, while Section 3 includes EOC checklists for each representative in the EOC. In addition, Appendix 2 includes hazard specific checklists, which indicate who is responsible and what is to be done during a specific hazard.

The Director of Emergency Services (City Manager) is assigned the responsibility of reviewing and updating the EOP annually. In order to prepare for disasters, the City will conduct an EOC table top or an EOC functional exercise at least once a year, simulating an actual incident or disaster. If the EOC is activated for a declared emergency, the City will prepare an After Action Report that includes corrective actions for the future.

General Plan

Today, Los Altos is a community grounded in the unique history of its agricultural and railroad culture, yet it is also a community of the 21st century that is prepared to face the challenges ahead. To meet these challenges, the General Plan for Los Altos is the primary source of long-range planning and policy direction that will be used to guide growth and preserve the quality of life within the community. Los Altos' General Plan facilitates hazard mitigation in several ways. Following is a brief summary of three General Plan Elements highlighting the capabilities for implementing and supporting hazard mitigation.

Natural Environmental and Hazards Element

Natural events and conditions such as earthquakes, landslides, flooding, and fire can endanger human life and property. Los Altos uses the term Natural Environmental and Hazards Element to address safety issues in the General Plan. Top ranking priorities of defining community characteristics were: 1) Safety in the Downtown area. 2) Safety in neighborhoods. 3) Safety in families. Re-occurring themes included balanced development (village atmosphere vs. new development), community involvement, neighborhood preservation, public safety, quality education, and youth development.

This element outlines several goals. The first of which focuses on minimizing risks of personal injury and property damage associated with seismic activity, landslides, and other geologic hazards. The following policies listed in the Safety Element document how Los Altos intends to achieve this goal:

Policy 1.1: Update acceptable levels of risk/life safety standards when necessary, and see that buildings are brought up to those standards, consistent with state law.

Policy 1.2: Avoid placement of critical facilities and high occupancy structures in areas known to be prone to ground failure during an earthquake.

Policy 1.3: Require soil analysis and erosion mitigation for all development proposed on sites know to be prone to erosion or ground failure.

The community of Los Altos is subject to periodic flooding hazards. Natural flooding results from overflow along the City's four creeks during major rainstorms. While in the past, creek flooding was addressed through channelization to increase the capacity of the creeks, the City prefers to preserve the natural resources along the creek beds and use less intrusive methods to minimize flooding hazards. Other flooding related hazards within the City include dam inundation if the Stevens Creek Dam fails, and potential mud and debris flow during rain storms on the few hillsides within the planning area.

Land Use Element

The purpose of the Land Use Element is to describe existing and future land use activity, which has been designed to achieve the City's long-range goals for physical development. The Element also addresses the relationship between development and environmental quality, potential hazards, and social and economic objectives. Land use planning takes into consideration housing needs identified in the Housing Element, natural and manmade hazards and development constraints identified in the Natural Environment & Hazards Element, and the open space and conservation policies outlined in the Open Space, Conservation& Community Facilities Element. The other General Plan elements ensure that infrastructure, utilities, and public facilities are available to accommodate planned land uses, and that the unique qualities of Los Altos are safeguarded and enhanced.

Future Development

The El Camino Real commercial corridor is located along the City's northern edge, shared with the Cities of Mountain View and Palo Alto. Commercial property abutting this six-lane arterial road has been identified in the Land Use Element as one of the few areas with underutilized land and potential to redevelop or intensify existing development without jeopardizing the small-town residential character of the City.

Housing Element

Los Altos maintains the H-7 voluntary code inspection program encompassing code compliance, rehabilitation, energy conservation, and minimum fire safety standards. Los Altos will continue the voluntary code inspection program encompassing code compliance, rehabilitation, energy conservation, and minimum fire safety standards.

Floodplain Management Plan

The City of Los Altos has found that flood hazard areas within their jurisdiction are subject to periodic inundation which can result in the loss of life and property, health and safety hazards, disruption of commerce and governmental services, and public expenditures for flood protection and relief. The City has also found that these flood losses are caused by obstructions in areas of special flood hazard which can increase flood heights and velocities. Therefore, the purpose of the City's Flood Hazard Area Regulations is to minimize expenditure of public money for costly flood-control projects, the need for rescue and relief efforts associated with flooding, prolonged business interruptions, and damage to public facilities and utilities. The ordinance also ensures that potential buyers are notified that property is in an area of special flood hazard and that those who occupy property in those areas are held responsible for their actions. A floodplain administer is responsible for the enforcement of this plan.

To reduce flood losses, the ordinance includes methods and provisions to control the alteration of natural floodplains, stream channels, and protective barriers; to control filling, grading, dredging and other development that can increase flood damage; to regulate the construction of flood barriers that can divert floodwaters or increase flood hazards in other areas; and to require that uses vulnerable to floods be protected against flood damage at the time of their construction. One of the provisions of this ordinance is that a development permit must be obtained before construction or development occurs within any area of special flood hazard, area of flood-related erosion hazard, or area of mudslide/mudflow. Construction standards, such as anchoring, building with flood resistant materials, and elevating and flood-proofing, are also required. The ordinance enforces that new and replacement water and sanitary sewage systems should be designed to minimize flood water infiltration and discharge into flood waters. Since floodways are extremely hazardous due to the velocity of floodwaters, no new construction should be developed in these areas, unless certification by a registered civil engineer or architect is provided demonstrating that the proposed development will not increase flood levels. Standards are also included for subdivisions, manufactured homes, as well as for mudslide and flood erosion prone areas.

Capital Improvements Plan

There are several projects detailed in Los Altos' Capital Improvement Plan (CIP) for the years 2009-2013 that could help mitigate potential hazards. Many of the projects listed in the CIP are to prevent traffic and pedestrian accidents from occurring. Street resurfacing projects, which also include repair to damaged curbs and gutters and minor drainage improvements, extend the life of existing street surfaces and may reduce traffic incidents. Adding a street slurry seal, a type of surface treatment, to roads is a preventative maintenance project that prevents moisture from penetrating the pavement and softening the base material supporting the pavement, thus also extending the life of roads in Los Altos and helping to reduce traffic incidents. Street striping projects improve the visibility of pavement markings, which is also important in preventing traffic accidents. In addition, concrete repair projects have a primary focus on replacing damaged sidewalks that represent hazards to pedestrians.

Utility maintenance projects are also included in the City's CIP. Annual sewer repair projects are undertaken by the City of Los Altos to prevent a utility mishap from occurring in the City. The City recently completed a CIP project by building a municipal service center fuel station, in order to provide an emergency fuel system in the event of a major disaster. The City believes that the emergency preparedness for both police and maintenance would be at a much higher level with the installation of the fuel tank.

13.3.2.4.2 Summary of Ordinances that Support Hazard Mitigation

Availabilit	Availability of Ordinances that Support Hazard Mitigation							
Jurisdiction	Flood Damage Prevention Ordinance	Zoning Ordinance	Subdivision Ordinance	Post-disaster Red/Rec. Ordinance	Building Code	Fire Code	National Flood Insurance Program	NFIP Community Rating System
City of Los Altos	Yes	Yes	Yes		Yes	Yes	Yes	Yes

The City of Los Altos identified several ordinances and policies currently utilized for hazard mitigation in the matrix of regional mitigation strategies prepared by ABAG as part of the 2010 plan update. Below is a summary of these key ordinances and policies.

General Plan

The General Plan was identified as a method for implementing hazard mitigation strategies. The sections relevant to hazard mitigation are summarized in the General Plan section.

Los Altos Municipal Code – Buildings and Construction

There is hereby adopted by reference as if fully set forth herein, the 2007 edition of the California Code of Regulations, Title 24, Part 1, incorporating the California Administrative Code, published by the International Code Council, and each and all of its regulations and provision. One copy is on file for use and examination by the public in the office of the city clerk. This section includes the building, plumbing, mechanical, electrical, energy and fire codes among others.

Specifically, the Fire Code states: The city council of the city of Los Altos hereby expressly finds that amendments to the California Fire Code adopted by this chapter and commencing with Section 12.24.080 are reasonably necessary for the protection of the public health, safety and welfare, due to the local climatic, geologic or topographical conditions specified as follows: The city of Los Altos experiences low humidity, high winds and warm temperatures during the summer months creating conditions which are particularly conducive to the ignition and spread of grass, brush and structure fires. Additionally, the city of Los Altos is geographically situated adjacent to active earthquake faults capable of producing substantial seismic events. Since the city of Los Altos is divided by creeks, an expressway and other substantial traffic corridors, the occurrence of a major earthquake would significantly impact the ability of fire crews to respond to emergencies should one or more bridges collapse or be substantially damaged. In addition, fire suppression capabilities would be severely limited should the water system be extensively damaged during the seismic event. Therefore, mitigation measures are necessary such as: automatic fire suppression systems, communications systems, access to buildings, seismic protection, safety controls for hazardous materials and other safe guards in order to minimize the risks to citizens, firefighters and property due to the severity of the fire threat and potential response delays.

Los Altos Municipal Code – Flood Hazard Area Regulations

The flood hazard areas of the city are subject to periodic inundation which can result in the loss of life and property, health and safety hazards, the disruption of commerce and governmental services, extraordinary public expenditures for flood protection and relief, and the impairment of the tax base, all of which adversely affect the public health, safety, and general welfare. Such flood losses are caused, among other things, by the cumulative effect of obstructions in areas of special flood hazard which increase flood heights and velocities and, when inadequately anchored, damage uses in other areas. Uses which are inadequately floodproofed, elevated, or otherwise protected from flood damage also contribute to the flood loss.

In order to accomplish its purposes, this chapter includes methods and provisions for:

A. Restricting or prohibiting uses which are dangerous to health, safety, and property due to water or erosion hazards or which result in damaging increases in erosion or in flood heights or velocities;

B. Requiring that uses vulnerable to floods, including facilities which serve such uses, be protected against flood damage at the time of their initial construction;

C. Controlling the alteration of natural floodplains, stream channels, and natural protective barriers which help accommodate or channel floodwaters;

D. Controlling filling, grading, dredging, and other development which may increase flood damage; and

E. Preventing or regulating the construction of flood barriers which will unnaturally divert floodwaters or which may increase flood hazards in other areas.

13.3.3 National Flood Insurance Program

For decades, the national response to flood disasters was simply to provide disaster relief to flood victims. Funded by citizen tax dollars, this approach failed to reduce losses and didn't provide a way to cover the damage costs of all flood victims. To compound the problem, the public generally couldn't buy flood coverage from insurance companies, because private insurance companies consider floods too costly to insure. In the face of mounting flood losses and escalating costs of disaster relief to U.S. taxpayers, Congress established the National Flood Insurance Program (NFIP). The goals of the program are to reduce future flood damage through floodplain management, and to provide people with flood insurance. Community participation in the NFIP is voluntary.

The City of Los Altos has participated in the National Flood Insurance Program since 1974. All residents of the City are eligible to purchase federal flood insurance. The City continues to maintain full compliance with the NFIP. There are no significant issues related to the community's participation or the City's implementation of the NFIP.

The Building, Engineering and Planning Divisions share this responsibility. The City of Los Altos participates in the National Flood Insurance Program (NFIP) by:

- Maintaining Flood Hazard Area Regulations limiting and regulating construction in floodplain to a higher regulatory standard;
- Requiring and maintaining Elevation Certificates for construction within the floodplain;
- Providing floodplain map information to property owners, realtors, lenders and insurance agents;
- Providing periodic outreach to property owners within the floodplain;
- Maintaining a list of floodplain management and flood protection documents in the library;

- Maintaining current floodplain maps and amendments, and special Santa Clara Water District floodplain studies;
- Managing stormwater runoff;
- Coordinating with the Santa Clara Water District on flood prevention assistance and open channel drainage system management; and
- Participating in the Community Rating System for the National Flood Insurance Program and maintaining a very good rating, thus qualifying our city for flood insurance rate reductions.

13.3.3.1 Community Rating System (CRS)

The CRS is a voluntary part of the National Flood Insurance Program that seeks to coordinate all flood-related activities, reduce flood losses, facilitate accurate insurance rating, and promote public awareness of flood insurance by creating incentives for a community to go beyond minimum floodplain management requirements. The incentives are in the form of insurance premium discounts. CRS ratings are on a 10-point scale (from 10 to 1, with 1 being the best rating), with residents of the community who live within FEMA's Special Flood Hazard Areas (SFHA) receiving a 5% reduction in flood insurance rates for every Class improvement in the community's CRS rating.

The City of Los Altos joined the Community Rating System in October 1991 and has a current class rating of 8. Properties within FEMA's Special Flood Hazard Areas in Los Altos receive a 10% reduction in flood insurance rates. Properties outside the SFHA within Los Altos receive a 5% discount in flood insurance rates.

All insurance rates are based on where the structure is located in FEMA's Flood Insurance Rate Maps (FIRMs). The most recent Digital FIRMs were adopted by the City on May 18, 2009.

13.3.3.2 Repetitive Loss Properties

The Federal Emergency Management Agency (FEMA) insures properties against flooding losses in the Bay Area through the <u>National Flood Insurance Program</u>.

As part of the process to reduce or eliminate repetitive flooding to structures across the United States, FEMA has developed an official Repetitive Loss Strategy. The purpose behind the national strategy is to identify, catalog, and propose mitigation measures to reduce flood losses to the relatively few number of structures that absorb the majority of the premium dollars from the national flood insurance fund.

A *repetitive loss property* is defined by FEMA as "a property for which two or more National Flood Insurance Program losses of at least \$1,000 each have been paid within any 10-year period since 1978."

The City of Los Altos has no repetitive flood loss properties.

Source: http://quake.abag.ca.gov/mitigation/floodloss/

13.3.4 Resource List:

Documents used in the assembly of this Capability Assessment include: City website, City FY10/11 Adopted Operating Budget, General Plan, Floodplain Management Plan, Capital Improvements Plan, Los Altos Municipal Code – Buildings and Construction, and Los Altos Municipal Code – Flood Hazard Area Regulations.

13.4 VULNERABILITY ASSESSMENT

13.4.1 Critical Facilities

During the development of this 2011 annex, the City identified 32 critical facilities. A summary listing of these facilities is shown in Table 13-13.

Facility Name	ADDRESS
Woodland Library	1975 Grant Road
STRUCTURE/RESTROOM	PORTLAND & MIRAMONTE
CLASSROOM	1575 HOLT AVENUE
MULTI-PURP@GRANT PARK	1575 HOLT AVENUE
GRANT PARK RESTROOM/PARK	FREMONT AVENUE & GRANT
MSC SHOP & SHED	707 FREMONT AVENUE
MSC GARAGE	707 FREMONT AVENUE
MSC CORP YARD	707 FREMONT AVENUE
MSC OFFICE/STORAGE	707 FREMONT AVENUE
FREMONT AVENUE BIKE BRIDGE	FREMONT AV & PERMANENTE CRK
POLICE DEPT	1 N. SAN ANTONIO RD
YOUTH CENTER	1 N. SAN ANTONIO RD
HISTORY HOUSE	51 S SAN ANTONIO ROAD
HILLVIEW HALL COMMUNITY CENTER	97 HILLVIEW AVE
HILLVIEW MULTI-PURPOSE	97 HILLVIEW AVE
HILLVIEW ADMINIST BLDG	97 HILLVIEW AVE
HILLVIEW SENIOR CITIZEN	97 HILLVIEW AVE
HILLVIEW CLASSROOMS 16-18	97 HILLVIEW AVE
HILLVIEW HOME	183 HILLVIEW
STG GARAGE	1 N. SAN ANTONIO RD

Table 13-13: City of Los Altos Critical Facilities

Facility Name	ADDRESS
SAN ANTONIO CLUB	647 S. SAN ANTONIO
HISTORY MUSEUM	1 N. SAN ANTONIO RD
THEATRE - LACT	97 HILLVIEW AVE
HILLVIEW ROOM 2 HAL BRADY	97 HILLVIEW AVE
HILLVIEW CHILDREN CENTER	97 HILLVIEW AVE
HILLVIEW CLASSROOMS 7,8,9	97 HILLVIEW AVE
HILLVIEW CLASSROOMS 13-15	97 HILLVIEW AVE
HETCH HETCHY BIKE BRIDGE	HETCH HETCHY & ADOBE CREEK
SHOUP PARK GARDEN BLDG.	400 UNIVERSITY AVE
SHOUP PRK WC	400 UNIVERSITY AVE
REDWOOD GROVE NATURE CENTER	482 UNIVERSITY AVE
REDWOOD GROVE CARETAKER RESIDENCE	482 UNIVERSITY AVE

This list of critical facilities is more recent than the listing delivered to ABAG during the regional planning process. Thus, the data available in ABAG's online database regarding critical facilities may be inaccurate. This list of critical facilities and available information for them is available digitally in an excel spreadsheet from the City. A complete printing of the critical facilities data is included in Los Altos Attachment 3: Los Altos Exposure Analysis.

13.4.2 Exposure Analysis

Exposure analyses are used to quantify assets which are "exposed" to risk. This is the first step towards understanding the complete value of assets at risk to identified hazards. This section includes an exposure analysis (discussion of assets at risk) for the profiled hazards in Section 4.

Overlay analyses (using GIS) were conducted for the mappable hazards such as wildfire, flood, and the earthquake related hazards. These analyses compare the location of the critical facilities with the mapped hazard area (i.e. floodplains, wildfire threat zones, shaking potential areas, etc.) and result in a list of facilities which are at risk to each hazard. Not all hazards are mappable and some hazards, such as drought, are equally likely throughout the entire County. For these hazards, a general exposure summary is presented in Section 13.4.2.1.

13.4.2.1 General Exposure

ABAG's website (<u>http://quake.abag.ca.gov/mitigation/landuse/</u>) presents the results of the regional exposure analysis through a searchable online database. Users can view the summaries of land use and infrastructure exposed to the mappable hazards. This section presents the general summary of landuse and infrastructure in the City of Los Altos. These should be considered at risk to the hazards of equal likelihood throughout the entire County geography (i.e. drought, extreme heat, thunderstorm, etc).

JURISDICTION:	Los Altos	
COUNTY:	Santa Clara	
HAZARD:	Land Use	
BASIS:	Existing Land Use, 2005 using 2009 hazar	rd mapping
		Total Acres

	Total Acres
TOTAL RESIDENTIAL LAND [excluding mixed use]:	2,722
1 unit/1-5 acre lot (Rural Residential)	46
1-3 units/acre	668
3-8 units/acre	1,953
>8 units/acre	55
Mobile Home Parks	0
TOTAL MIXED RESIDENTIAL/COMMERCIAL:	0
Within a Land Area	0
Within a Building	0
Mixture of Above or Unknown	0
TOTAL MIXED COMMERCIAL/INDUSTRIAL:	9
TOTAL INDUSTRIAL [excluding mixed]:	1
Light Industrial	0
Heavy Industrial	0
Salvage/Recyling, Mixture or Unknown	0
Food Processing, Warehousing	0
TOTAL MAJOR INFRASTRUCTURE:	889
Roads, Highway and Related Facilities	874
Rail Stations, Yards and Related Facilities	0
Airports	0
Ports	0
Power Facilities	0
Municipal Wastewater Facilities	0
Municipal Water Supply Facilities	0
Communication Facilities	15
InfrastructureOther, Unknown	0
TOTAL MILITARY:	0
Military Residential	0
Military Hospital	0
Military Communications	0

Military Airport or Port	0
General Military	0
Open Military Lands	0
Closed Military Facilities	0
TOTAL COMMERCIAL/SERVICES [excluding mixed]: Subtotal-Commercial:	<u>392</u>
	145
Retail/Wholesale	65
Research/Office	62
Comm. Outdoor Recreation	0
Other, Mixture or Unknown	18
Subtotal-Education:	140
Educational Offices and Day Care	0
Elementary/Secondary	139
Colleges/Universities	0
Stadium Facilities	0
University Housing	0
Day Care Facilities	1
Subtotal-Hospitals and Health Care	11
Trauma Center Hospitals	0
Community or Local Hospitals	8
Surgery Centers	0
State Prisons	0
State Mental Health Facilities	0
Clinics and Long-Term Care	3
Subtotal-Public Institutions:	96
Convention Centers	0
Sports Stadiums	0
Churches/Synagogues/Other	75
City Halls/County Administration	1
Local Jails	0
Local Police/Fire/Emergency	1
Other-Comm. Centers/Libraries	19
TOTAL URBAN OPEN:	66
Golf Courses	0
Racetracks	0
Campgrounds and Other	0
Cemeteries	1
Parks	39
VacantCleared for Redevelopment	0
VacantUndeveloped	27

Mixed Urban Open, Including Parks	0
TOTAL AGRICULTURE:	0
Cropland and Pasture	0
Orchards/Groves/Vineyards	0
Greenhouses	0
Confined Feeding	0
Farmsteads and Inactive	0
TOTAL RANGELAND:	0
Herbaceous Range	0
Shrub and Brush	0
Mixed Range	0
TOTAL WETLANDS [Based on USGS Mapping]:	0
Forested	0
Non-Forested	0
Salt Evaporators	0
WetlandsUnknown	0
TOTAL FOREST LAND:	0
Deciduous	0
Evergreen	0
Mixed Forest	0
TOTAL SPARSELY VEGETATED:	0
Beaches	0
Other Sand	0
Bare Rock	0
Mines/Quarries	0
TransitionalLandfills	0
TransitionalOther	0
TransitionalMixture	0
Mixed Sparsely Vegetated	0
	========
	Total Acres
TOTAL LIDDANI LAND.	1 070
TOTAL URBAN LAND:	4,078
TOTAL NON-URBAN LAND:	U 4 079
GRAND TOTAL:	4,078

Source: Association of Bay Area Governments, 2009.

Note: Because of independent rounding, subcategories may not add to totals.

JURISDICTION:	Los Altos
COUNTY:	Santa Clara
HAZARD:	Land Use
BASIS:	Existing Infrastructure, 2009

	Total Miles
ROADS:	143
Interstate Highway	1
Primary US/State Highway	3
Secondary State/Co Highway	24
Local Road	111
Misc Ramp/Road	3
TRANSIT:	0
Altamont Commuter Express (ACE)	0
Amtrak	0
Bay Area Rapid Transit (BART)	0
Caltrain	0
San Francisco Muni Metro	0
Santa Clara VTA	0
RAIL:	0
All Railroads	0
PIPELINES:	135
Pipelines Under Roads	135

Source: Association of Bay Area Governments, 2009. Miles of pipeline is an approximation based on miles of road within water service area boundaries and does not include major auqeducts. Miles of pipeline is miles of water pipelines. Miles of sewer pipelines should be approximately the same.

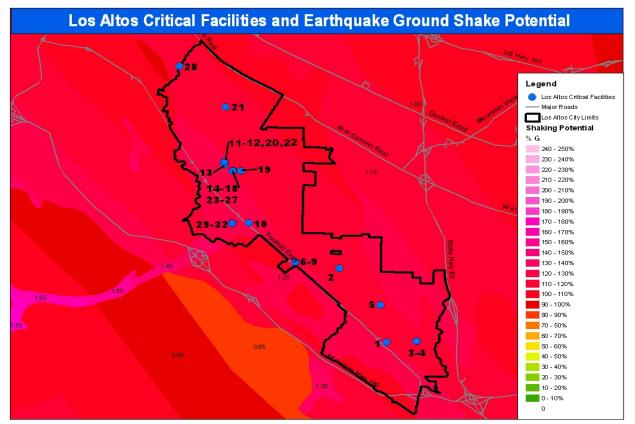
Note: Because of independent rounding, subcategories may not add to totals.

13.4.2.2 Critical Facilities Exposure by Hazard

ABAG's website (<u>http://quake.abag.ca.gov/mitigation/cf2010/</u>) presents the results of the regional facilities exposure analysis through a searchable online database. Users can view the summaries of how many facilities are exposed to the mappable hazards by category: health care facilities, schools, critical facilities, and bridges/interchanges. For the purposes of developing a City specific mitigation strategy, this section identifies which of the City's critical facilities are located in the mapped hazard areas.

The complete results from ABAG's exposure analysis are available digitally in an excel spreadsheet from the City. A complete printing of these results is included in Los Altos Attachment 3: Exposure Analysis. It should be noted that the critical facilities used in the following sections have been updated since ABAG's conducted exposure analysis. There may be some discrepancies with the identified critical facilities below and those in Los Altos Attachment 3: Exposure Analysis.

13.4.2.2.1 Earthquake Related Hazards



Ground Shaking

Source: CA Department of Conservation

Santa Clara County Hazard Mitigation Plan May 11, 2012

			Peak	Perceive		Instru mental	BLDG	Contents
	Critical		Acceleration	d	Potential	Intensi	Insured	Insured
ID	Facility	Address	(%G)	Shaking	Damage	ty	Value	Value
		Fremont						
	Fremont	Avenue and						
	Ave BIKE	Permanente			Very			
10	BRIDGE	CRK	125	Extreme	Heavy	X+	\$67,000	\$0
	Hillview							
	ADMINIST	97 Hillview			Very		\$138,23	
16	BLDG	Avenue	125	Extreme	Heavy	X+	1	\$0
	Hillview							
	CHILDRE	97 Hillview			Very		\$359,22	
25	N CENTER	Avenue	125	Extreme	Heavy	X+	7	\$0
	Hillview							
	CLASSRO	97 Hillview			Very		\$334,47	
27	OMS 13-15	Avenue	125	Extreme	Heavy	X+	9	\$0
	Hillview						-	ψ υ
	CLASSRO	97 Hillview			Very		\$345,55	
18	OMS 16-18	Avenue	125	Extreme	Heavy	X+	5	\$0
	Hillview				5			
	CLASSRO	97 Hillview			Very		\$351,54	
26	OMS 7,8,9	Avenue	125	Extreme	Heavy	X+	6	\$0
	HILLVIEW							
	HALL							
	Community	97 Hillview			Very		\$502,52	
14	Center	Avenue	125	Extreme	Heavy	X+	7	\$191,610
	Hillview							
	MULTI-	97 Hillview			Very		\$349,05	
15	PURPOSE	Avenue	125	Extreme	Heavy	X+	1	\$0
	Hillview							
	Room 2							
	HAL	97 Hillview			Very		\$347,94	
24	BRADY	Avenue	125	Extreme	Heavy	X+	1	\$0
	Hillview							
	SENIOR	97 Hillview			Very		\$330,52	
17	CITIZEN	Avenue	125	Extreme	Heavy	X+	7	\$0
	HISTORY	51 S San			Very		\$178,53	
13	HOUSE	Antonio Road	125	Extreme	Heavy	X+	0	\$29,870

			Peak	Perceive		Instru mental	BLDG	Contents
	Critical		Acceleration	d	Potential	Intensi	Insured	Insured
ID	Facility	Address	(%G)	Shaking	Damage	ty	Value	Value
	History	1 North San			Very		\$2,484,	
22	MUSEUM	Antonio Road	125	Extreme	Heavy	X+	542	\$0
	MSC							
	CORP	707 Fremont			Very			
8	YARD	Avenue	125	Extreme	Heavy	X+	\$74,754	\$0
	MSC	707 Fremont			Very		\$262,67	
7	GARAGE	Avenue	125	Extreme	Heavy	X+	1	\$0
	MSC							
	OFFICE/ST	707 Fremont			Very		\$599,54	
9	ORAGE	Avenue	125	Extreme	Heavy	X+	5	\$0
	MSC SHOP	707 Fremont			Very		\$466,83	
6	& SHED	Avenue	125	Extreme	Heavy	X+	2	\$0
	POLICE	1 North San			Very		\$1,639,	
11	DEPT	Antonio Road	125	Extreme	Heavy	X+	488	\$949,619
	Redwood							
	Grove							
	Caretaker							
	RESIDENC	482 University			Very		\$129,76	
32	Е	Avenue	125	Extreme	Heavy	X+	0	\$0
	Redwood							
	Grove							
	NATURE	482 University			Very		\$387,67	
31	CENTER	Avenue	125	Extreme	Heavy	X+	7	\$0
	Shoup Park							
	GARDEN	400 University			Very		\$752,43	
29	BLDG.	Avenue	125	Extreme	Heavy	X+	0	\$0
	SHOUP	400 University			Very			
30	PRK WC	Avenue	125	Extreme	Heavy	X+	\$52,090	\$0
	STG	1 North San			Very			
20	GARAGE	Antonio Road	125	Extreme	Heavy	X+	\$80,065	\$0
	THEATRE	97 Hillview			Very		\$255,96	
23	- LACT	Avenue	125	Extreme	Heavy	X+	6	\$0
	YOUTH	1 North San			Very		\$491,95	
12	CENTER	Antonio Road	125	Extreme	Heavy	X+	4	\$12,246
	Woodland	1975 Grant						
1	Library	Road	115	Violent	Heavy	IX		
	CLASSRO	1575 Holt					\$536,07	
3	OM	Avenue	115	Violent	Heavy	IX	1	\$0

						Instru		
			Peak	Perceive		mental	BLDG	Contents
	Critical		Acceleration	d	Potential	Intensi	Insured	Insured
ID	Facility	Address	(%G)	Shaking	Damage	ty	Value	Value
	Grant Park	Fremont						
	RESTROO	Avenue and						
5	M/PARK	Grant	115	Violent	Heavy	IX	\$40,922	\$0
	Hetch							
	Hethcy	Hetch Hetchy						
	BIKE	and Adobe						
28	BRIDGE	Creek	115	Violent	Heavy	IX	\$0	\$0
	HILLVIEW	183 Hillview					\$162,06	
19	HOME	Avenue	115	Violent	Heavy	IX	2	\$0
	MULTI-							
	PURP@GR							
	ANT	1575 Holt					\$625,75	
4	PARK	Avenue	115	Violent	Heavy	IX	8	\$0
	RESTROO	Portland and						
2			115	X7: -1t	TT	IV	\$24.400	¢0
2	М	Miramonte	115	Violent	Heavy	IX	\$34,409	\$0
	SAN							
	ANTONIO	647 S San					\$151,80	
21	CLUB	Antonio	115	Violent	Heavy	IX	9	\$4,064

Soft Story Multi-Family Dwellings

In 2003, the Collaborative for Disaster Mitigation at San Jose State University completed an *"Inventory of Soft-First Story Multi-Family Dwellings in Santa Clara County*". At that time, the city of Los Altos had 19 soft-first story multi-family buildings including 222 residential units housing 555 occupants. Figure 13-1 below identifies the locations of these buildings.

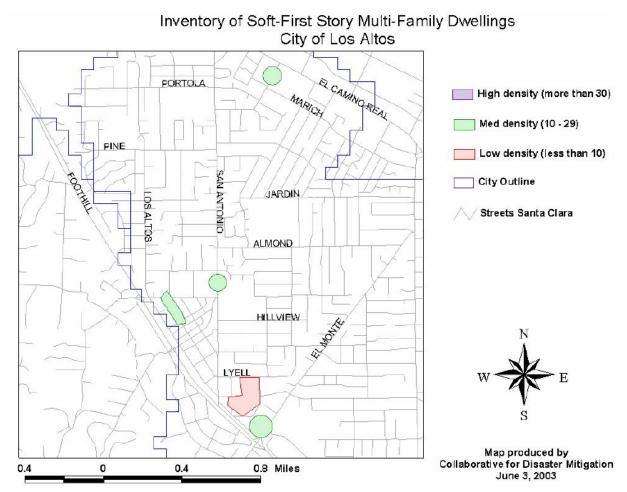
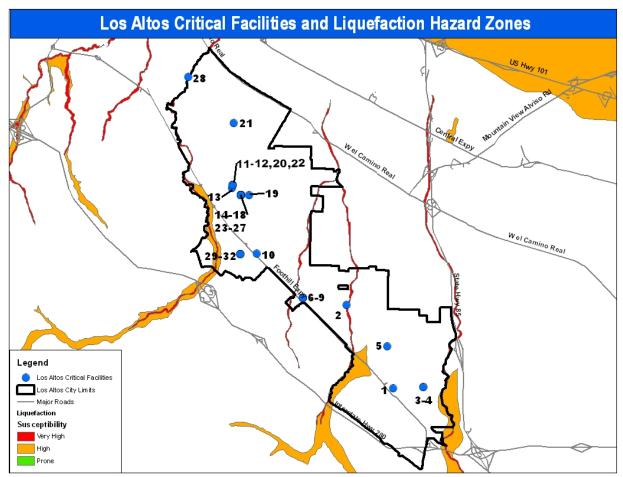


Figure 13-1: Inventory of Soft-First Story Multi-Family Dwellings-City of Los Altos

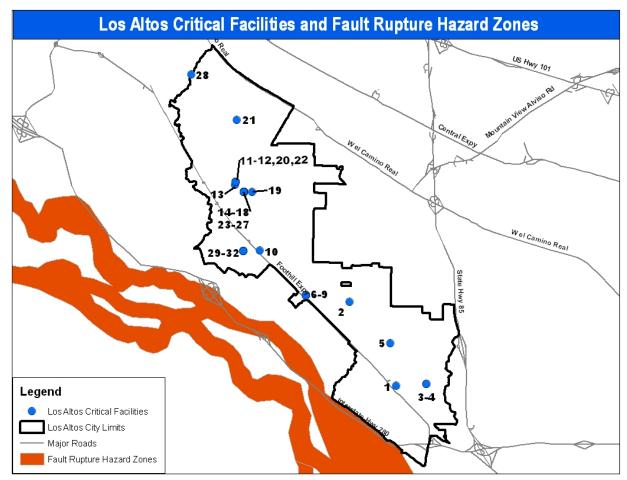
Earthquake Induced Liquefaction



Source: Santa Clara Planning Office

				BLDG	Contents
Мар			Liquefaction	Insured	Insured
ID	Critical Facility	Address	Hazard Zone	Value	Value
	Hetch Hetchy Bike	Hetch Hetchy and			
28	Bridge	Adobe Creek	Very High	0	0

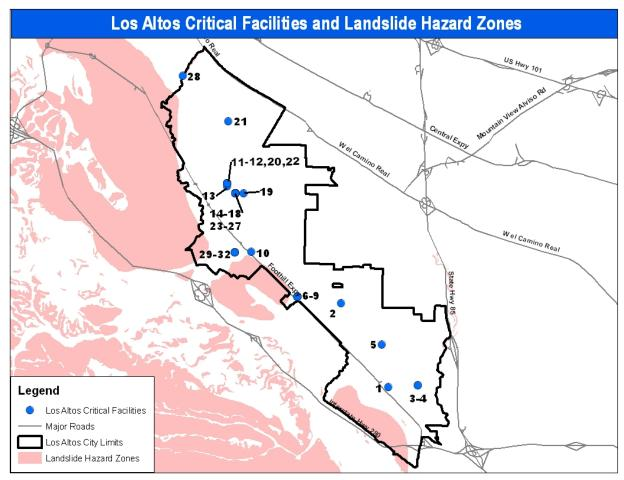
Surface Rupture



Source: California Geologic Survey, State of CA Department of Conservation

There are no critical facilities located within fault rupture hazard zones in Los Altos, CA.

Earthquake Induced Landslides



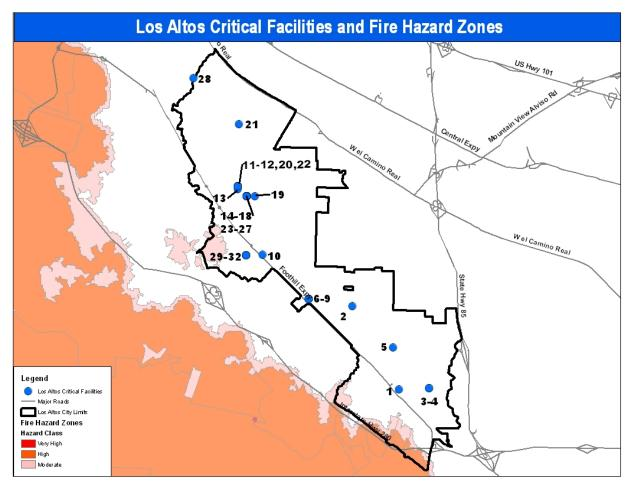
Source: Santa Clara Planning Office, CA State Department of Conservation

There are no critical facilities located within a landslide hazard zone in Los Altos, CA.

13.4.2.2.2 Infrastructure Failure

The City of Los Altos does not have any unique concerns or vulnerabilities regarding the hazard of infrastructure failure as presented in Section 4.

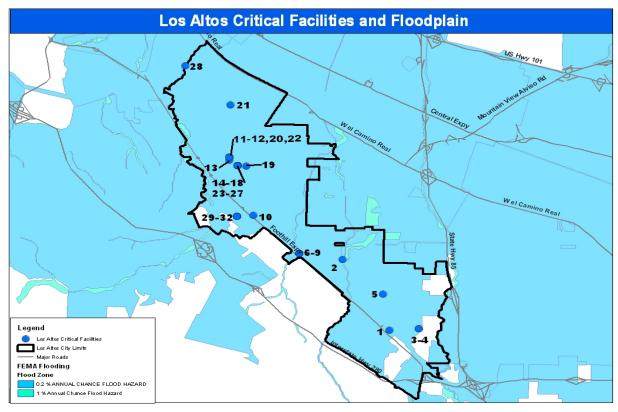
13.4.2.2.3 Wildfire



Source: CA Department of Forestry and Fire Protection

There are no critical facilities located in a fire hazard zone in Los Altos, CA.

13.4.2.2.4 Flooding



Source: FEMA- Santa Clara County DFIRM, 2009

The Municipal Service Center (MSC) is particularly susceptible to receiving damage from a flood hazard event. The MSC contains the primary Emergency Operations Center (EOC).

Мар			Flood Zone (% annual	Bldg Insured	Contents Insured
ID	Critical Facility	Address	chance)	Value	Value
	Hetch Hetchy Bike	Hetch Hetchy and			
28	Bridge	Adobe Creek	1%	\$0	\$0
2	Public Restroom	Portland and Miramonte	1%	\$34,409	\$0
3	Classroom	1575 Holt Avenue	.2%	\$536,071	\$0
	Fremont Avenue	Fremont Avenue and			
10	Bike Bridge	Permanente CRK	.2%	\$67,000	\$0
	Grant Park	Fremont Avenue and			
5	Restroom/Park	Grant	.2%	\$40,922	\$0
	Hillview Administ				
16	Bldg	97 Hillview Avenue	.2%	\$138,231	

Map		Adduces	Flood Zone (% annual	Bldg Insured	Contents Insured
ID	Critical Facility	Address	chance)	Value	Value
25	Hillview Children	07 Hillinian Avanua	20/	\$250.227	
25	Center Hillview	97 Hillview Avenue	.2%	\$359,227	
27	Classrooms 13-15	97 Hillview Avenue	.2%	\$334,479	
21	Hillview	97 Hillview Avenue	.2%	\$334,479	
18	Classrooms 16-18	97 Hillview Avenue	.2%	\$345,555	
10	Hillview	97 milliview Avenue	.2%	\$545,555	
26		97 Hillview Avenue	.2%	\$251 546	
20	Classrooms 7, 8, 9 Hillview Hall	97 Hinview Avenue	.2%	\$351,546	
14		97 Hillview Avenue	.2%	\$502 527	¢101 ¢10
14	Community Center		20/	\$502,527	\$191,610
19	Hillview Home	183 Hillview Avenue	.2%	\$162,062	
15	Hillview Multi-	07 11:11	.2%	¢240.051	
15	Purpose	97 Hillview Avenue	20/	\$349,051	
24	Hillview Room 2	07 11:11	.2%	¢247.041	
24	Hal Brady	97 Hillview Avenue	20/	\$347,941	
17	Hillview Senior	07.1111	.2%	¢220.527	
17	Citizen	97 Hillview Avenue	20/	\$330,527	#20.070
13	History House	51 S San Antonio Road	.2%	\$178,530	\$29,870
~~		1 North San Antonio	.2%	\$2.404.542	
22	History Museum	Road		\$2,484,542	
8	MSC Corp Yard	707 Fremont Avenue	.2%	\$74,754	\$0
7	MSC Garage	707 Fremont Avenue	.2%	\$262,671	\$0
	MSC		.2%		
9	Office/Storage	707 Fremont Avenue		\$599,545	\$0
6	MSC Shop & Shed	707 Fremont Avenue	.2%	\$466,832	\$0
	Multi-Purp@Grant		.2%		
4	Park	1575 Holt Avenue		\$625,758	\$0
		1 North San Antonio	.2%		
11	Police Dept	Road		\$1,639,488	\$949,619
	Redwood Grove		.2%		
	Caretaker				
32	Residence	482 University Avenue		\$129,760	
	Redwood Grove		.2%		
31	Nature Center	482 University Avenue		\$387,677	
21	San Antonio Club	647 S San Antonio	.2%	\$151,809	\$4,064
	Shoup Park Garden		.2%		
29	BLDG	400 University Avenue		\$752,430	

			Flood		
			Zone (%	Bldg	Contents
Map			annual	Insured	Insured
ID	Critical Facility	Address	chance)	Value	Value
30	Shoup PRK WC	400 University Avenue	.2%	\$52,090	
		1 North San Antonio	.2%		
20	STG Garage	Road		\$80,065	
23	Theater-LACT	97 Hillview Avenue	.2%	\$255,966	
1	Woodland Library	1975 Grant Road	.2%		
		1 North San Antonio	.2%		
12	Youth Center	Road		\$491,954	\$12,246

Sea Level Rise

There are no facilities in the City of Los Altos at risk to sea level rise.

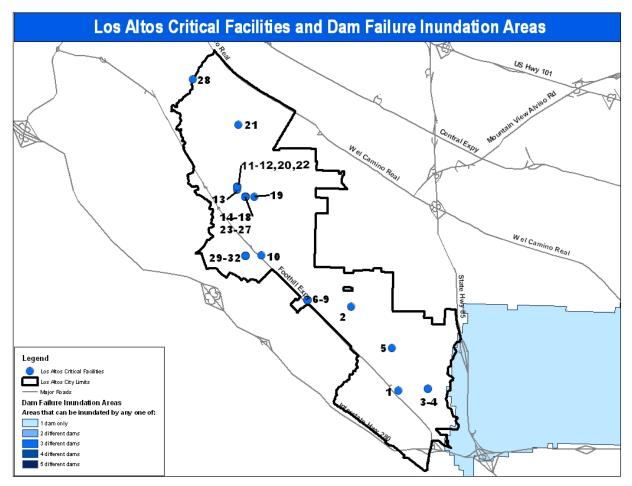
13.4.2.2.5 Drought

All populations, facilities, and assets are equally at risk to impact from drought. The City of Los Altos does not have any unique concerns regarding the hazard of drought as presented in Section 4.

13.4.2.2.6 Solar Storm

All populations, facilities, and assets are equally at risk to impact from solar storm events. The City of Los Altos does not have any unique concerns regarding the hazard of solar storm as presented in Section 4.

13.4.2.2.7 Dam Failure



Source: ABAG, 1995. Dam data from State of California Office of Emergency Services

There are no critical facilities located in a dam failure inundation area in Los Altos, CA.

The Stevens Creek dam and water district reservoir is uphill from the City of Los Altos and present hazards of inundation due to high ground shake potential in the area.

13.4.2.2.8 Disease Outbreak

All populations, facilities, and assets are equally at risk to impact from disease outbreak. The City of Los Altos does not have any unique concerns regarding the hazard of disease outbreak as presented in Section 4.

13.4.2.2.9 Freeze

All populations, facilities, and assets are equally at risk to impact from freeze occurrences. The City of Los Altos does not have any unique concerns regarding the hazard of freeze as presented in Section 4.

13.4.2.2.10 Wind

All populations, facilities, and assets are equally at risk to impact from high winds. The City of Los Altos does not have any unique concerns regarding the hazard of wind as presented in Section 4.

13.4.2.2.11 Heat

All populations, facilities, and assets are equally at risk to impact from extreme heat events. The City of Los Altos does not have any unique concerns regarding the hazard of heat as presented in Section 4.

13.4.2.2.12 Agricultural Pest

Agricultural pests are not of particular concern to the City of Los Altos.

13.4.2.2.13 Thunder and Lightning

All populations, facilities, and assets are equally at risk to impact from thunder and lightning events. The City of Los Altos does not have any unique concerns regarding the hazard of thunder and lightning as presented in Section 4.

13.4.2.2.14 Siltation – Bay Area

Siltation is not of particular concern to the City of Los Altos.

13.4.2.2.15 Tornado

All populations, facilities, and assets are equally at risk to impact from tornado occurrences. The City of Los Altos does not have any unique concerns regarding the hazard of tornado as presented in Section 4.

13.4.2.2.16 Hazardous Materials

Hazardous Materials spills are not of particular concern to the City of Los Altos.

13.4.2.2.17 Landslide and Debris Flow

Landslide and Debris Flow is not of particular concern to the City of Los Altos.

13.4.2.2.18 Other Hazards

Land Subsidence is not of particular concern to the City of Los Altos. Expansive Soils are not of particular concern to the City of Los Altos. Hailstorms are not of particular concern to the City of Los Altos. Tsunami is not a hazard of concern for the City of Los Altos. Volcano eruptions are not a hazard of concern for the City of Los Altos.

13.5 MITIGATION STRATEGY

13.5.1 Primary Concerns

Based on the exposure analysis, the most critical facilities in the City of Los Altos are at risk of being impacted by ground shaking or flooding. The City is mitigating flood risk on an ongoing basis through the floodplain management ordinance and participation in the NFIP. The City of Los Altos is primarily concerned with potential impacts from Stevens Creek Dam failing and unmapped faults under Foothill College.

13.5.2 Mitigation Actions

In addition to participating in the Local Planning Team and supporting the implementation of the prioritized county-wide mitigation actions, the City of Los Altos identified the following potential mitigation actions for implementation within the City.

Problem Statement:

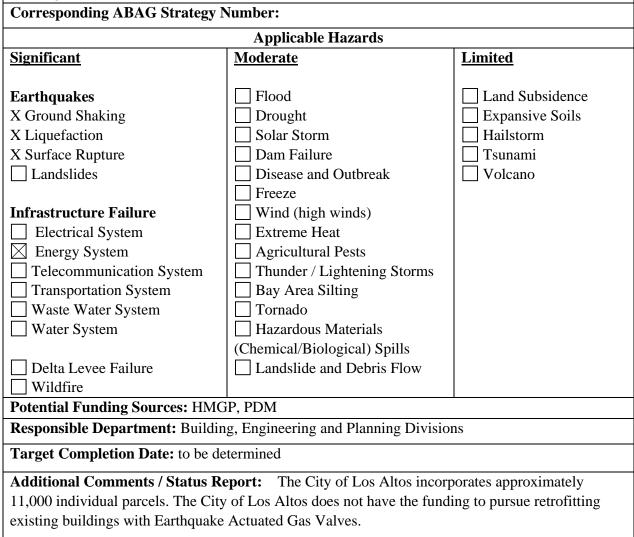
Approximately ½ of the City of Los Altos residential neighborhoods are without storm drain systems. Minor flooding occurs in low lying areas and become more impacted during severe storms.

Project Description: City has started a storm drain master plan and identified areas needing storm drain system. Funding will be needed implement master plan construction requirements.

Corresponding ABAG Strategy Number: INFR Flooding d-5, d-6						
Applicable Hazards						
Significant	Moderate	Limited				
Earthquakes Ground Shaking Liquefaction Surface Rupture Landslides Infrastructure Failure Electrical System Energy System Telecommunication System Transportation System Waste Water System Water System Delta Levee Failure Wildfire	 Flood Drought Solar Storm Dam Failure Disease and Outbreak Freeze Wind (high winds) Extreme Heat Agricultural Pests Thunder / Lightening Storms Bay Area Silting Tornado Hazardous Materials (Chemical/Biological) Spills Landslide and Debris Flow 	 Land Subsidence Expansive Soils Hailstorm Tsunami Volcano 				
Potential Funding Sources: HMGP	, PDM					
Responsible Department: Engineering Services Division						
Target Completion Date: to be determined						
Additional Comments / Status Report: The City has allocated \$306,000 for the storm drain master plan. Project is at 85% completion. Funding for implementation has yet to be determined.						

Problem Statement: The City of Los Altos is located in a highly active seismic region. Specifically, Seismic Design Category "D" and "E", these categories are considered the most dangerous areas of potential ground shaking (earthquakes). Commencing January 2011, in order to mitigate seismic hazards, the City of Los Altos shall implement the following four areas including but not limited to; health and safety of the general public, loss of life, fire and structural damage to buildings.

Project Description: The City of Los Altos requires State Architect approved Earthquake Actuated Gas Shut off Valves on all new, replaced, repaired, and relocated gas meters. 2) Los Altos requires more restrictive code regulations for lateral and uplift braced wall designs than the newly adopted 2010 California Building Code. 3) The City requires new commercial and residential buildings including additions over 50% to existing floor areas to be outfitted with fire suppressions systems. 4) Pre-approved engineered seismic plans are available at no cost to the general public to facilitate existing wood framed structures being earthquake retrofitted without the cost of hiring licensed engineers. Additional grant funding is needed to retrofit existing buildings with approved Earth Quake Actuated Gas Valves.



Problem Statement:

While critical city - owned structures have been identified, there has not been a seismic assessment of these structures including essential services facilities.

Project Description:

Program to implement the seismic assessment study of city-owned structures and essential services facilities. The intent of the program is to prioritize recommendations from the study to address needs for seismic retrofit or other recommended actions for pre-disaster mitigation.

Corresponding ABAG Strategy Number:

Applicable Hazards					
Significant	<u>Moderate</u>	Limited			
Earthquakes	 Flood Drought Solar Storm Dam Failure Disease and Outbreak Freeze Wind (high winds) 	 Land Subsidence Expansive Soils Hailstorm Tsunami Volcano 			
 Electrical System Energy System Telecommunication System Transportation System Waste Water System Water System Delta Levee Failure Wildfire 	 Wind (ingit winds) Extreme Heat Agricultural Pests Thunder / Lightening Storms Bay Area Silting Tornado Hazardous Materials (Chemical/Biological) Spills Landslide and Debris Flow 				
Potential Funding Sources: HMGP, PDM, No current funding sources exist. Need is recognized.					
Responsible Department: Planning and Engineering					
Target Completion Date: Open					
Additional Comments / Status Report: While no funding exists for this program, pre-disaster grant funding will be researched					

13.6 PLAN MAINTENANCE

13.6.1 Monitoring, evaluating, updating the plan

The City of Los Altos Police Department will be responsible for ensuring that this annex is monitored on an on-going basis. However, the major disasters affecting Los Altos' community, legal changes, notices from ABAG (as the lead agency in this process), notices from Santa Clara County (lead agency for the County-wide Annex), and other triggers will be used as well. Finally, the Annex will be a discussion/work item on the City's Emergency Operations Center agenda each year, and department heads and other emergency preparedness staff, who serve in the City's Emergency Operations Center, will focus on evaluating the Annex in light of technological and political changes that may occur during the year or other significant events. This group, in collaboration with Santa Clara County, will be responsible for determining if the plan should be updated.

The City of Los Altos is committed to reviewing and updating this plan annex at least once every five years, as required by the Disaster Mitigation Act of 2000. The City's Emergency Services Coordinator will contact ABAG four years after this plan is approved to ensure that ABAG plans to undertake the plan update process. If so, the City plans to participate in the multi-jurisdictional plan. If ABAG is unwilling or unable to act as the lead agency in the multi-jurisdictional effort, other agencies will be contacted, including the Santa Clara County Office of Emergency Services. The jurisdictions within Santa Clara County should continue to work together on updating this multi-jurisdictional plan.

The public will continue to be involved whenever the plan is updated or as appropriate during the monitoring and evaluation process. Prior to adoption of updates, the City will provide the opportunity for the public to comment on the updates. A public notice will be published prior to the meeting to announce the comment period and meeting logistics. Moreover, the City will engage stakeholders in community emergency planning.

13.6.2 Point of Contact

Comments or suggestions regarding this plan may be submitted at any time to Paul Arguelles, Sergeant.

Contact information: parguelles@losaltosca.gov, 650-947-2663

13.7 CITY OF LOS ALTOS APPENDIX

13.7.1 Los Altos Attachment 1: Outreach Materials

The City of Los Altos notified residents and businesses of the hazard mitigation planning process by distributing promotional announcements regarding the public opportunity to respond to the online survey. This Attachment includes those outreach materials.



Public Review Period:

What is Hazard Mitigation?

Hazard mitigation is "*any action taken to reduce or eliminate the long-term risk to human life and property from natural hazards*^{"1}. In California this definition has been expanded to include both natural and man-made hazards.

We understand that hazard events will continue to occur, and at their worst can result in death and destruction of property and infrastructure. The work done to minimize the impact of hazard events to life and property is called Hazard Mitigation. Often, these damaging events occur in the same locations over time (i.e. flooding along rivers), and cause repeated damage. Because of this, Hazard Mitigation is often focused on reducing repetitive loss, thereby breaking the disaster cycle.

The essential steps of Hazard Mitigation are:

- 1. Hazard identification
- 2. Vulnerability analysis
- 3. Defining a hazard mitigation strategy
- 4. Implementation of hazard mitigation activities and projects

1. Hazard Identification

First we must discover the location, potential extent, and expected severity of hazards. Hazard information is often presented in the form of a map or as digital data that can be used for further analysis. It is important to remember that many hazards are not easily identified, for example, many earthquake faults lie hidden below the earth's surface.

2. Vulnerability Analysis

Once hazards have been identified, the next step is to determine who and what would be at risk if the hazard event occurs. Natural events such as earthquakes, floods, and fires are only called disasters when there is loss of life or destruction of property. For example, the magnitude 7.9 Denali, AK earthquake in 2002 did far less damage than the magnitude 6.7 Northridge, CA earthquake in 1994 because there were few people and buildings in the areas shaken by the Alaskan quake.

3. Defining a Hazard Mitigation Strategy

Once we know where the hazards are, and who or what could be affected by a disaster, we have to strategize about what to do to prevent a disaster from occurring or to minimize the effects if it does occur. The end result should be a Hazard Mitigation plan that identifies long-term strategies that may include planning, policy changes, programs, projects and other activities, as well as how to implement them. Hazard Mitigation plans should be done at every level including individuals, businesses, state, local, and federal governments.

4. Hazard Mitigation Activities and Projects

Once the Hazard Mitigation plans and strategies are developed, they must be followed for any change in the disaster cycle to occur. Hazard mitigation activities are meant to be permanent or long-term fixes and include a number of options such as:

 Land-use planning and regulation of development in hazard zones such as floodplains and wildland-urban interface areas.

- Development and enforcement of building codes The Seismic Safety Commission has identified stringent building codes and standards as the primary reason why California has suffered relatively low damages during hazard events.
- Retrofitting structures this can include activities such as seismic retrofits to reduce damage from earthquakes, elevating buildings in flood-prone areas, and reroofing with fire-resistant shingles.
- Removing structures from hazardous areas.

There are many other types of mitigation activities that can be done by individuals, businesses, and government. You can be part of the solution to break the disaster cycle by being aware of the hazards that may affect you and your community and becoming active in your community's hazard mitigation planning process.

¹ As defined in 44 Code of Federal Regulations (CFR), Subpart M, Section 206.401.

gel for providing leadership ment Chief Kenneth Waldvo-Clara County Fire Departnuty since and service to the commu-

ment. retireupon his a plaque him with honored 1978 and Wald-



Waldvogel

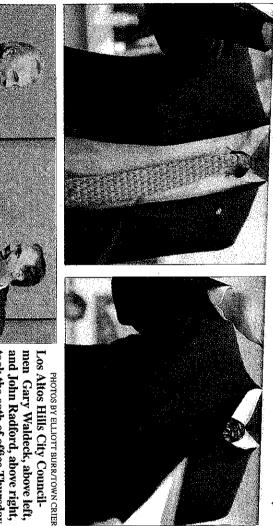
er/engineer and held several vogel positions, including fire inspecstarted in the ranks as firefight

Officer in 2008 and graduated from the 21st Century Leader assistant fire chief, before be deputy chief of training and deputy chief of operations, fire captain, battalion chief tor, fire prevention supervisor ship Academy. fication as an Executive Fire National Fire Academy certiing appointed county fire chief 2007. Waldvogel earned

Ron Packard said as he presented Waldvogel with the ments is impressive," Mayor plaque. "Your list of accomplish-

ship with Los Altos," Waldvogel said. nization and of our relation-"I'm so proud of our orga-Waldvogel's replacement

has not been named



were termed-out after eight and John Radford, above right, years. Ginger Summit is the Dean Warshawsky, left, who They replace Breene Kerr and took the oath of office Thursday town's new mayor.

City seeks residents' input on disaster preparedness

Town Crier Report

through Jan. 15. available on the city's Web site ous event. An online survey is advance of a significant hazardprepare and equip residents in The city of Los Altos is soplanning. The goal is to liciting input on disaster

special districts – are required ernments - cities, counties and of 2000, all state and local government's Disaster Mitigation Act According to the federal gov-

> sasters. event of natural or man-made didition for federal funding in the to develop comprehensive local hazard mitigation plans as a con-

not have a current state-approved gation Plan, which will be an anies is under way to draft the 2010 Tuck Younis. A collaborative ef-Hazard Mitigation Plan, accordies in Santa Clara County, does Santa Clara County Hazard Mitifort with other participating citing to a report by Police Chief Los Altos, like many other cit-

nex to the regional Bay Area plan, he said.

residents on disaster planning, begin gathering feedback from liminary stage, it's important to Younis said. Although the plan is in its pre-

to the Santa Clara County Lo-Younis said. scheduled in the first half of 2011. cal Planning Team for inclusion, the plans before submitting them The city council must approve

www.losaltosca.gov For more information, visit

> revenue for several years. resenting his software company's Los Altos man accused of misrep-L turned the conviction of a 10 unanimously over-

reversed 15 counts of securities evidence to prove Goyal guilty. ecution did not provide sufficient McAfee Inc.), citing that the proswork Associates Inc. (previously mer chief financial officer of Netfraud against Prabhat Goyal, forthe 9th Circuit, in a 3-0 ruling, The U.S. Court of Appeals for

in" accounting. product, a method termed "sellcustomers actually purchased the prematurely stating sales before ing revenue figures artificially by a jury found him guilty of inflattice in 2007 charged Goyal and The U.S. Department of Jus-

accounting rules to materially afficiently prove that Goyal violated that the prosecution did not suffect revenue. But the appeals court ruled

bounds," Chief Judge Alex Koz overreached by trying to stretch recent cases in which courts have inski wrote in a concurrence. criminal law beyond its proper found that federal prosecutors "This is just one of a string of

ment is reviewing the decision but torneys' Office said the departcouldn't comment further. A spokesman for the U.S. At-

elliottb@latc.com. Contact Elliott Burr at

Page 4 / Los Altos Town-Crier / December 22, 2010



CITY OF LOS ALTOS POLICE DEPARTMENT ONE NORTH SAN ANTONIO ROAD LOS ALTOS, CALIFORNIA 94022 PHONE (650) 947-2770 FAX (650) 947-2704

****PRESS RELEASE****

Announcing the release of the Review Draft for the Santa Clara County Local Hazard Mitigation Plan and the City of Los Altos Annex

Is your home or office building susceptible to damage from earthquakes, wildfires, floods, or utility service interruption? Do you want to help increase the likelihood that you can recover from disasters and prevent future damage from these and other natural hazards?

Public review and comment is being solicited for the Review Draft of the Santa Clara County Local Hazard Mitigation Plan 2011 Update. This plan is currently under review by the California Emergency Management Agency (Cal EMA) and the Federal Emergency Management Agency (FEMA) to ensure compliance with the Federal Disaster Mitigation Act of 2000 allowing the County and participating cities to maintain eligibility to receive federal mitigation grant funding. The City of Los Altos has participated in this planning process and developed an annex to this plan detailing the City's specific hazard risks and approaches to increase resiliency.

PDF versions for the Santa Clara County LHMP and the Los Altos Annex draft may be reviewed or downloaded <u>from http://www.sccgov.org/portal/site/oes/</u> by clicking on the LHMP link in the left column.

With a grant from the Federal Emergency Management Agency (FEMA), the Santa Clara County Office of Emergency Services has coordinated with the incorporated cities to update the county's Hazard Mitigation Plan. The planning process has involved thirteen incorporated cities, the Santa Clara Valley Water District, and major employers in Silicon Valley. The 2011 updated local hazard mitigation plan is an annex to the regional plan titled "*Taming Natural Disasters: Multi-Jurisdictional Local Hazard Mitigation Plan for the San Francisco Bay Area*" which may be viewed at: http://quake.abag.ca.gov/mitigation/.

The Santa Clara County Local Hazard Mitigation Plan 2011 Update is being coordinated by the Santa Clara County Office of Emergency Services. If you have any questions or wish to comment on the Santa Clara County LHMP or Los Altos annex, please contact the County's consultant: Corinne Bartshire at <u>cbartshire@dewberry.com</u> or 415.295.7116.



LOS ALTOS POLICE DEPARTMENT

April 19, 2011

Dear Community Member,

On behalf of the Los Altos Police Department, I am pleased to invite you to review or download the Public Review Draft of the **2011 Santa Clara County Hazard Mitigation Plan Update and the City of Los Altos Annex.** Input from you or your organization will be invaluable to increasing disaster resiliency in our community.

PDF versions for the Santa Clara County Hazard Mitigation Plan and the City of Los Altos annex can be accessed at the following link:

http://www.sccgov.org/portal/site/oes/agencychp?path=%2Fv7%2FEmergency%20Services%2C%20Offic e%20of%20%28DEP%29%2FLHMP

The review draft has been submitted to the California Emergency Management Agency (Cal EMA) and is undergoing review for compliance with the Federal Disaster Mitigation Act of 2000. Upon receiving Cal EMA & the Federal Emergency Management Agency's (FEMA's) comments we will prepare a final plan update for adoption by the City Council. At this time, we welcome comments from interested agencies and the general public.

If you have any questions or wish to comment on either the Santa Clara County LHMP or the City of Los Altos annex, please contact the County's consultant: Corinne Bartshire at <u>cbartshire@dewberry.com</u> or (415) 295-7116. Comments submitted before May 31, 2011 will be reviewed and integrated into the final plan for adoption, as appropriate. Comments submitted after that date will be recorded for future updates to the plan.

Please take a moment to visit the Santa Clara County Office of Emergency Services website at <u>http://www.sccgov.org/portal/site/oes/</u>. This plan is a countywide plan developed in partnership with 13 participating cities and representatives from the private sector. It will be added to the regional plan titled *"Taming Natural Disasters: Multi-Jurisdictional Local Hazard Mitigation Plan for the San Francisco Bay Area"* which may be viewed at <u>http://quake.abag.ca.gov/mitigation/</u>.

The purpose of the plan is to identify hazard threats to Santa Clara County and prioritize methods for reducing risks of future damage through specific mitigation actions. Preparation of this plan with approval from the California Emergency Management Agency (Cal EMA) and Federal Emergency Management Agency (FEMA) enables the County and participating jurisdictions to apply for mitigation grant funds per the Disaster Mitigation Act of 2000. You can read more information about this program and mitigation grant funding on the Cal EMA Hazard Mitigation Portal (<u>http://hazardmitigation.calema.ca.gov/</u>).

Please forward this message to fellow residents and community members of the City of Los Altos. We sincerely appreciate your time and cooperation in helping our community become more resilient.

Thank you for your participation!

Bartshire, Corinne

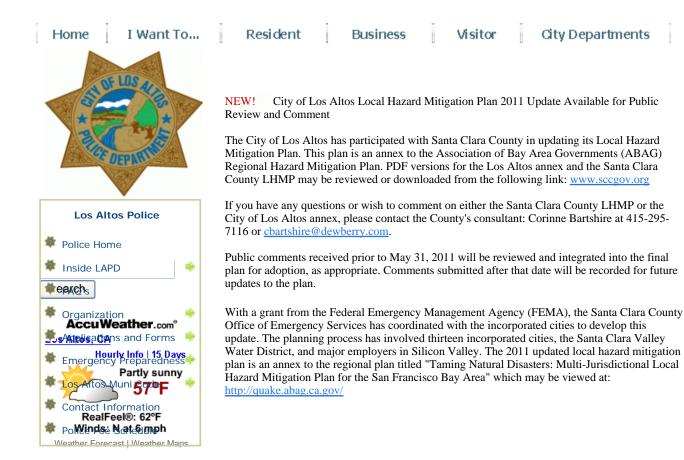
From: Sent:	Matt Hartley [MHartley@losaltosca.gov] Thursday, April 21, 2011 4:32 PM
To:	julie@losaltoschamber.org; msmith@calwater.com; LSALTOSCROOK@aol.com; vccarpenter@gmail.com; californiaandrea@comcast.net; lisa.towell@yahoo.com;
•	BCPandMore@gmail.com
Cc:	Bartshire, Corinne
Subject:	email distribution
Attachments:	Hazard Mitigation Email final PDF 4-19-2011.pdf; Draft hazard mitigation email 4-19-2011.doc

Community members,

You have expressed an interest in receiving email information regarding the updating of the Los Altos Hazard Mitigation Plan and the County of Santa Clara Plan. Attached are a PDF version and a Microsoft Word version that will allow you to link to the new updates and drafts that have been sent to the California Emergency Management Agency and the Federal Emergency Management Agency. Should you have any questions or comments, you may respond via the attached links.

Thank you,

Matthew Hartley, Sergeant Los Altos Police Department 1. North San Antonio Road 650-947-2801



13.7.2 Los Altos Attachment 2: Los Altos Strategies 2010

The City of Los Altos participated in ABAG's revision of the regional strategies for development of this annex. Appendix G of Taming Natural Hazards presents a summary list of mitigation strategies with regional priorities and the hazards mitigated. The City ranked those strategies in a spreadsheet provided by ABAG. This is a summary of those rankings.

		Los Altos		
Strategy	Priority		Responsible Agency or Department	Comments
ECON-a-1	0		Community Devlopment Dept	
ECON-a-2				
ECON-b-1 ECON-b-2	•			
ECON-b-3	-			
		Underfunded	Building Division	Surveys Building Dept
ECON-b-5	•			
ECON-b-6				
ECON-b-7	n/a			
ECON-b-8	n/a			
ECON-b-9	Existing		Engineering / Planning / If plans submitted	
ECON-c-1	Existing			City has no unreinforced
	n/o			Masonry
ECON-c-2		Underfunded		
<u>ECON-c-4</u>	-	Undendided		
	•	Underfunded		
ECON-d-2	-			
ECON-d-3	-			
ECON-e-1	Existing		Santa Clara County Fire / Los Altos Public Works	
ECON-e-2	NYC			
ECON-e-3	NYC			
ECON-e-4	Existing			Title 12 LAMC
ECON-e-5	Existing		BUILDING DEPT	2007 CBC
	-	Underfunded		Minimal Exposure
	-	Underfunded		
ECON-e-8			Central Fire	No current funding
ECON-e-9	n/a			City does not have high-rise or high occupancy buildings of this nature
ECON-e-10	Existing			Los Altos Central Fire
ECON-e-11	NYC			
ECON-e-12	Existing		Public Works Santa Clara County Water District	
ECON-e-13	n/a			
ECON-f-1	Existing		Los Altos Community Development	
ECON-f-2	Existing		LOS ALTOS PLANNING DEPT	LAMC CODE TITLE 12
ECON-f-3	Existing		LOS ALTOS PLANNING DEPT	
ECON-f-4	Existing		City of Los Altos PUBLIC WORKS	
ECON-f-5	Existing		Clty of Los Altos PUBLIC WORKS / City website	

JURISDICTION: Los Altos

ECON-f-6	Existing	City of Los Altos Planning Dept	LAMC CODE TITLE 12
ECON-f-7	NYC		
ECON-f-8	NYC		
ECON-f-9	Existing		Same as regional approach
ECON-g-1	Existing	City of Los Altos Building and Planning Departments	Standard Operating Procedure
ECON-g-2	Existing Underfunded	City of Los Altos Building and Planning Departments	SOP
ECON-h-1	Existing	City of Los Altos Building and Planning Departments	2007 CBC
ECON-h-2	Existing		
ECON-h-3	Existing Underfunded	Santa Clara County Fire Department / Community Development CDD	
ECON-i-1	Existing Underfunded	Los Altos Building Department / Office of Emergency Services	SAP Program
ECON-i-2	NYC		
ECON-i-3	Existing Underfunded		
ECON-i-4	Existing Underfunded		
ECON-i-5	Under Study	Community Development Dept	
ECON-i-6	n/a		
ECON-j-1	Existing	City of Los Altos Website	
ECON-j-2	Existing Underfunded	Los Altos Police Department / City of Los Altos Website	
ECON-j-3	NYC		
ECON-j-4	n/a		
ECON-j-5	n/a		NO CERT PROGRAM
ECON-j-6	n/a		
ECON-j-7	Existing	City of Los Altos Website	
ECON-j-8	NYC		
ECON-j-9	n/a		
<u>ECON-j-10</u>	n/a		
<u>ECON-j-11</u>	n/a		
<u>ECON-j-12</u>	n/a		
<u>ECON-j-13</u>	Existing	City of Los Altos Website	
EDUC-a-1	n/a	Los Altos/ Mountain View School Districts	The City is a separate entity from the school districts.
EDUC-a-2	Existing Underfunded		Los Altos Schools have been recently remodeled
EDUC-a-3	n/a		The City is a separate entity from the school districts.
EDUC-a-4	n/a		N/A
EDUC-a-5			
EDUC-a-6	n/a		
EDUC-b-1	n/a		
EDUC-b-2	n/a		
EDUC-b-3	n/a		

EDUC-c-1	n/a		
EDUC-c-2	n/a	Santa Clara County Fire Department	
EDUC-c-3			No Cert Program locally
EDUC-c-4			
EDUC-c-5	n/a		
EDUC-c-6			
EDUC-c-7	n/a		
EDUC-d-1	n/a	City maintains informational website for residents / school children living within city boundaries.	
EDUC-d-2	n/a		
ENVI-a-1	Existing	Community Development Dept	General Plan
ENVI-a-2	Existing	Community Development Dept / Police Dept. / Santa Clara County Fire	
ENVI-a-3	Existing	Community Development Department	State Code / General Plan
ENVI-a-4	Under Study	Santa Clara Calley Water District	
ENVI-a-5	Existing	Santa Clara Calley Water District	
<u>ENVI-a-6</u>	Existing		Santa Clara Valley Urban Run-off Pollution Prevention Program (SCVURPPP)
<u>ENVI-a-7</u>	Existing	Public Works Community Development Dept	Santa Clara Valley Urban Run-off Pollution Prevention Program (SCVURPPP)
ENVI-a-8	Existing		Chatper 12.60 LAMC
<u>ENVI-a-9</u>	Existing	Community Development Dept / Santa Clara County Fire	
<u>ENVI-a-10</u>	Existing	Santa Clara County Household Hazardous waste/ City of Los Altos	Santa Clara Valley Urban Run-off Pollution Prevention Program (SCVURPPP)
<u>ENVI-a-11</u>	Existing		
<u>ENVI-a-12</u>	Existing Underfunded	Santa Clara Valley Water District/ City of Los Altos	Chapter 11.02 LAMC
<u>ENVI-a-13</u>	NYC/blank	Santa Clara Valley Water District/ City of Los Altos	General Plan
ENVI-b-1	Existing	City of Los Altos Planning Dept. / City Administration	
ENVI-b-2	Existing Underfunded	City of Los Altos	ICLEI Report Risk Mgr.
ENVI-b-3	Existing Underfunded	Community Development CDD	Downtown Urban Design plan
<u>ENVI-b-4</u>	Existing Underfunded	City of Los Altos Bicycle / Ped plan Traffic Commission	General Plan
ENVI-b-5	NYC		
ENVI-b-6	Existing Underfunded	Community Development CDD	Ch. 12.66 LAMC Gen Pln
ENVI-b-7	Existing Underfunded	Los Altos Finance Dept	
ENVI-b-8	NYC/blank	Los Altos Building Dept	
ENVI-b-9	Existing Underfunded		Standard Operation Proc
ENVI-b-10	Existing Underfunded	City of Palo Alto	

	NYC/blank	City of Los Altos	General Plan
	•	City of Los Altos Planning Dept.	
	NYC/blank	City of Los Altos Administration	City website / News letter
ENVI-c-1	n/a		
ENVI-c-2	n/a		
ENVI-c-3	n/a	City Managar's Office / Building /	
<u>GOVT-a-1</u>	-	City Manager's Office / Building / Planning	
	Existing Underfunded		
<u>GOVT-a-3</u>	Existing	City Administration / Police Department/ Municipal Services /	
<u>GOVT-a-4</u>	Existing Underfunded	Information Technology/ Emergency Prep/ Administration	
<u>GOVT-a-5</u>	Existing		
<u>GOVT-a-6</u>	n/a		
<u>GOVT-a-7</u>			
<u>GOVT-a-8</u>			
<u>GOVT-a-9</u>	Existing	Building and Planning Community Development	
<u>GOVT-a-10</u>	Existing	City of Los Altos Building and Planning Department	
<u>GOVT-a-11</u>	Existing	City of Los Altos Building and Planning Department	
<u>GOVT-a-12</u>	n/a		
<u>GOVT-a-13</u>	NYC/blank		
GOVT-b-1	Existing Underfunded		
<u>GOVT-b-2</u>	Existing	Los Altos Police Department / City Administration	
GOVT-b-3	Existing Underfunded	Information Technology Division & Emergency Preparedness Coordinator	
GOVT-b-4	Existing Underfunded	Emergency Operations Plan / EOC plan	
GOVT-b-5	NYC/blank		
GOVT-c-1	Existing	Santa Clara County Emergency Services	
GOVT-c-2	n/a		City no longer maintains
GOVT-c-3	Existing	Los Altos General Plan	
GOVT-c-4	Existing		
<u>GOVT-c-5</u>	Existing Underfunded	PPE Equipment purchased/ under EPREP Grant/ Santa Clara County OES	EMPG Grant assisted
<u>GOVT-c-6</u>	Existing Underfunded	Los Altos Information Technology Dept / Los Altos Police Department Services Manager / County Wide / State wide prep	
GOVT-c-7	Existing Underfunded		
GOVT-c-8	n/a		
<u>GOVT-c-9</u>	Existing	Completed EOC center 2009	

<u>GOVT-c-10</u>	Existing Underfunded	EMA / Santa Clara County / Los Altos	
		Police Department/ Santa Clara County Fire Department	
<u>GOVT-c-11</u>	Existing	Santa Clara County Fire Department / Los Altos Police Department	
<u>GOVT-c-12</u>	Existing	·	
	-	Los Altos Police Department	New Phone System call back (Alert SCC)
<u>GOVT-c-14</u>	Existing Underfunded	Los Altos Police Department	
<u>GOVT-c-15</u>	NYC		
<u>GOVT-c-16</u>	Existing		
<u>GOVT-c-17</u>	Existing		
<u>GOVT-c-18</u>	Existing Underfunded	County Fire	
<u>GOVT-c-19</u>	NYC		
<u>GOVT-c-20</u>	n/a		
<u>GOVT-c-21</u>	n/a		Not below a dam
<u>GOVT-c-22</u>	n/a		
<u>GOVT-c-23</u>	n/a		
<u>GOVT-c-24</u>	Existing Underfunded	Los Altos Police Department	
<u>GOVT-c-25</u>	NYC/blank		
GOVT-d-1	Existing		
GOVT-d-2	Very High		
<u>GOVT-d-3</u>	Existing		
GOVT-d-4	Existing		
<u>GOVT-d-5</u>	Existing Underfunded	Fire Protection District / Santa Clara County Fire Department	
<u>GOVT-d-6</u>	Existing	Santa Clara County Fire Department	
<u>GOVT-d-7</u>	Existing	Los Altos Building Department / Planning Department	
<u>GOVT-d-8</u>	Existing Underfunded	Los Altos Administration	
<u>GOVT-d-9</u>	n/a		
<u>GOVT-d-10</u>	NYC/blank		
<u>GOVT-e-1</u>	Existing Underfunded	ABAG	
<u>GOVT-e-2</u>	NYC/blank		
HEAL-a-1	Existing Underfunded	COMMUNITY DEVELOPEMNT DEPARTMENT / CDD / PLANNING	
HEAL-a-2	n/a	Reference Public Health Department	Los Altos does not maintain a hospital within the city.
HEAL-a-3	Existing	Santa Clara County Public Health Dept.	
HEAL-a-4	Existing	Santa Clara County Public Health Dept.	
HEAL-a-5	Existing Underfunded		
HEAL-a-6	Existing Underfunded	Santa Clar County Public Health Dept	
<u>HEAL-a-7</u>	Existing	Los Altos Police Department / Santa Clara County Fire/ Santa Clara County EMA	City maintains resource information on city website. Other printed materials on site.

	Lligh		
HEAL-b-1	High		
HEAL-b-2	High		
HEAL-b-3	High	Les Altes Dalias Desertes est/ Conta	
HEAL-c-1	Existing	Los Altos Police Department/ Santa Clara County Health Dept	City has designated POD site locations identified and pre planned for Distribution
HEAL-c-2	Existing	Santa Clara County OES/ Santa Clara County Public Health	
HEAL-c-3	Existing	Santa Clara County OES/ Santa Clara County Public Health	
HEAL-c-4	Existing	Santa Clara County Health Dept / Santa Clara County Fire Department	
HEAL-c-5	Existing	Santa Clara County Health Department	
HEAL-c-6	NYC/blank		
HSNG-a-1	Existing	Community Development Dept CDD	Chapter 1260 LAMC
HSNG-a-2	Existing Underfunded	Community Development Dept CDD	General Plan LAMC CH. 12.44
HSNG-a-3	Existing	Recreation Dept/ Police Dept/	
HSNG-a-4	n/a		
HSNG-b-1	Existing Underfunded	Community Development Dept / CDD	Title 12 LAMC
HSNG-b-2	Existing	Community Development Dept / CDD	Title 12 LAMC
HSNG-b-3	Existing	Community Development Dept / CDD	Title 12 LAMC
HSNG-b-4	Existing	Community Development Dept / CDD	Title 12 LAMC
HSNG-b-5	Existing	Community Development Dept / CDD	General Plan
HSNG-b-6	Moderate	Community Development Dept / CDD	Informational
HSNG-b-7	n/a		
HSNG-b-8	n/a		
HSNG-b-9	Existing Underfunded		The City is in agreement with this strategy but does not have a role in the implementation
HSNG-c-1	Existing	Community Development Dept CDD	
HSNG-c-2	Existing	Community Development Dept CDD	Title 12 LAMC
HSNG-c-3	n/a		
HSNG-c-4	Existing Underfunded	Communit Development CDD	Building Official Surveys
HSNG-c-5	n/a		
HSNG-c-6	n/a		
HSNG-c-7	n/a		
HSNG-c-8	n/a		
HSNG-c-9	Under Study	Community Development Dept	
HSNG-d-1	Existing	Community Develoment Dept	Building Official Surveys
HSNG-d-2	n/a		
HSNG-d-3	NYC	Community Develoment Dept	
HSNG-d-4	NYC	Community Develoment Dept	
HSNG-e-1	n/a		No Mobile homes within city boundaries

HSNG-e-2	n/a		This category does not exist
HSNG-e-3	Existing	Community Development CDD Los Altos Building Dept.	General Plan / 2007 Building codes
HSNG-e-4	Existing Underfunded		General Plan
HSNG-f-1	Existing	Community Development CDD	Title 12 LAMC/ 2007 Building code
HSNG-f-2	Existing	Community Development CDD	
HSNG-g-1	Existing	Santa Clara County Fire Dept	General Plan
HSNG-g-2	n/a		
HSNG-g-3	Existing		
HSNG-g-4	n/a		
HSNG-g-5	n/a	Community Development Dept CDD	
<u>HSNG-g-6</u>	Existing	Community Development Dept CDD / Santa Clara County Fire Dept	2007 Building / Fire Codes
HSNG-g-7	Existing	Community Development / CDD / Santa Clara County Fired Dept	
<u>HSNG-g-8</u>	Existing Underfunded	Santa Clara County Fire Department / Santa Clara Valley Water District / Cal Water	
HSNG-g-9	Existing Underfunded	Santa Clara County Fire Department	
HSNG-g-10	Existing Underfunded	Santa Clara County Fire Department	
HSNG-g-11	Existing Underfunded	Santa Clara County Fire Department	
HSNG-g-12	n/a		
HSNG-g-13	Existing	Community Development SCC Fire Department	
HSNG-g-14	Existing	Community Development SCC Fire Department	
HSNG-g-15	n/a	Not Applicable	
HSNG-g-16	Existing	Santa Clara County Fire Department	
HSNG-g-17	Existing Underfunded	Santa Clara County Fire Department / Santa Clara Valley Water District	
HSNG-g-18	Existing	Community Development Building Department / 2007 Building and Fire Code	
HSNG-g-19	Moderate	Community Development / Santa Clara County Fire Department / PG&E	
HSNG-g-20	NYC/blank		
HSNG-h-1	NYC/blank		
HSNG-h-2	Existing	Communtiy Development Department CDD	12.60 LAMC
HSNG-h-3	Existing	Communtiy Development Department CDD	12.60 LAMC
HSNG-h-4	Existing	Communtiy Development Department CDD	Chapter 10.16 LAMC NPDES Permit
HSNG-h-5	Existing	Public Works / Engineering	General Plan
HSNG-h-6	Existing	Police Department / Engineering / Public Works	

HSNG-h-7	Existing	Communtiy Development Department CDD	12.60 LAMC
HSNG-h-8	Existing	Communtiy Development Department CDD/Public Works	General Plan
HSNG-h-9	Existing	Communtiy Development Department CDD	General Plan
HSNG-h-10	Moderate	Communtiy Development Department CDD	Same as Regional priority
HSNG-i-1	NYC/blank		
HSNG-i-2	Existing	Los Altos Planning Department / Public Works	
<u>HSNG-j-1</u>	NYC/blank		
<u>HSNG-j-2</u>	Existing	Community Develoment Dept	Same as regional priority
HSNG-k-1	NYC/blank		
HSNG-k-2	Existing	City website / Community Development	
<u>HSNG-k-3</u>	Existing Underfunded	City website / Community Development/ Emergency Preparation guidelines Citizen Corps Council	
HSNG-k-4	n/a		
HSNG-k-5	NYC		
HSNG-k-6	Existing	County / Sate Emergency Prep	City no longer maintains CERT PROGRAM
HSNG-k-7	n/a	American Red Cross Citizen Corps	
HSNG-k-8	n/a		
<u>HSNG-k-9</u>	Existing Underfunded	Crime Prevention Block Captains/ Los Altos Police Department	
HSNG-k-10	NYC		
HSNG-k-11	Existing	Disaster Preparation / City Website / Citizen Corps / Santa Clara County Fire	
HSNG-k-12	Moderate	Provision to HAM operators / Assist / Emergency Mgmt.	
<u>HSNG-k-13</u>	Existing	Los Altos Planning Dept	City website referral
HSNG-k-14	NYC		
HSNG-k-15	n/a		
HSNG-k-16	n/a		City of Los Altos has no shoreline properties
INFR-a-1	Existing Underfunded	Publice Works (MSC)	Recognize / Not lead in Strategy
INFR-a-2	n/a		Los Altos is not a Dam owner
INFR-a-3	Existing	Police Dept / Municipal Service / City Administration	
INFR-a-4	Existing Underfunded	City Administration / Municipal Services / Planning Dept	Underfunded
INFR-a-5	Existing	County Transportation support	

<u>INFR-a-6</u>	Existing		Los Altos and Palo Altos RWCP Partners meet regularly re wast water issues
INFR-a-7	Existing	City of Los Altos Planning Dept, Public Works Dept.	
<u>INFR-a-8</u>	Existing Underfunded	In Place City of Los Altos PD/ MSC to operate critical facilility needs	
INFR-a-9	NYC		
<u>INFR-a-10</u>	Existing Underfunded	Refurbished local pedestrian pathway bridges bordering city	
<u>INFR-a-11</u>	Existing Underfunded	Critical backup generators in place Police and MSC	
INFR-a-12	Under Study	Los Altos Planning Department	
<u>INFR-a-13</u>	n/a		Not a Dam Owner
INFR-a-14	Existing	Los Altos PD / EOC / Part of SCC EMA	
<u>INFR-a-15</u>	Existing	Los Altos Police Department Santa Clara County Fire	Standard Operating procedures
<u>INFR-a-16</u>	Existing	City Cooling Centers/ Police Department policy/Communications via County of Santa Clara City provides cooling centers	
<u>INFR-a-17</u>	Existing	MTC	
INFR-a-18	Existing Underfunded	Santa Clara County office of Emergency Services / Emergency Mgrs / Los Altos Police Department	
<u>INFR-a-19</u>	Existing	Los Altos Public Works / Cal Water / City of Palo Alto	
<u>INFR-a-20</u>	Existing Underfunded	Los Altos Public Works	
<u>INFR-a-21</u>	Existing	In place at Los Altos PD and Municipal Service Center 707 Fremont Ave. Los Altos / EOC backup	
INFR-a-22	NYC/blank		
<u>INFR-b-1</u>		City of Los Altos does not have City Transportation System	
INFR-b-2	Existing		
INFR-b-3	Existing Underfunded		
INFR-b-4	Existing Underfunded	Cal Water Retrofit water tanks.	
INFR-b-5	Existing Underfunded		
INFR-b-6	Existing Underfunded	Not applicable in Los Altos	
INFR-b-7	Existing	Standard Operating procedures	
INFR-b-8	Existing	Standard Operating procedures	
INFR-b-9	Existing		The city is in agreement but does not have a lead in this project
<u>INFR-b-10</u>	NYC/blank		
	Eviating Underfunded		

INFR-c-1 Existing Underfunded SANTA CLARA COUNTY FIRE / CAL WATER

INFR-c-2	Existing Underfunded	SANTA CLARA COUNTY FIRE / LOS ALTOS PUBLIC WORKS	
INFR-c-3	Existing		
INFR-c-4	Existing	No new development in wild fire areas within city.	
INFR-c-5	Existing	Santa Clara County Fire Department	
INFR-c-6	Existing	Santa Clara County Fire Department	Minimal Open Space in City
INFR-c-7	Existing Underfunded	Santa Clara County Fire Department Public Works	
INFR-c-8	NYC/blank		
INFR-d-1	Existing Underfunded	Santa Clara Valley Water District	
INFR-d-2	Existing Underfunded	Cal Water / Santa Clara Valley Water District	
INFR-d-3	Existing	Los Altos Public Works	
INFR-d-4	Existing Underfunded	Santa Clara Valley Water / District	
INFR-d-5	Existing Underfunded	Los Altos Public Works	
INFR-d-6	Existing Underfunded	Santa Clara Valley Water / Cal Water LOS ALTOS PUBLIC WORKS	
INFR-d-7	Existing	Santa Clara Valley Water / Cal Water	
INFR-d-8	Existing Underfunded	Cal Water / Santa Clara Valley Water District / MSC	
INFR-d-9	Existing Underfunded		City does not maintain a reservoir
<u>INFR-d-10</u>	Existing		N/A
INFR-d-11	Existing Underfunded		
<u>INFR-d-11</u> INFR-d-12	U U	Planning Dept.	
	Existing		
INFR-d-12 INFR-d-13	Existing n/a	Planning Dept. City does not maintain waste water	
INFR-d-12 INFR-d-13	Existing n/a Existing Underfunded	Planning Dept. City does not maintain waste water treatment facility Public Works / Cal Water / Santa Clara	
INFR-d-12 INFR-d-13 INFR-d-14 INFR-d-15	Existing n/a Existing Underfunded Existing	Planning Dept. City does not maintain waste water treatment facility Public Works / Cal Water / Santa Clara Valley Water Public Works / Cal Water / Santa Clara	
INFR-d-12 INFR-d-13 INFR-d-14 INFR-d-15	Existing n/a Existing Underfunded Existing Existing Underfunded	Planning Dept. City does not maintain waste water treatment facility Public Works / Cal Water / Santa Clara Valley Water Public Works / Cal Water / Santa Clara Valley Water Cal Water / Santa Clara Valley Water	
INFR-d-12 INFR-d-13 INFR-d-14 INFR-d-15 INFR-d-16	Existing n/a Existing Underfunded Existing Existing Underfunded	Planning Dept. City does not maintain waste water treatment facility Public Works / Cal Water / Santa Clara Valley Water Public Works / Cal Water / Santa Clara Valley Water Cal Water / Santa Clara Valley Water District / MSC	
INFR-d-12 INFR-d-13 INFR-d-14 INFR-d-15 INFR-d-16 INFR-d-17	Existing n/a Existing Underfunded Existing Existing Underfunded n/a	Planning Dept. City does not maintain waste water treatment facility Public Works / Cal Water / Santa Clara Valley Water Public Works / Cal Water / Santa Clara Valley Water Cal Water / Santa Clara Valley Water District / MSC	
INFR-d-12 INFR-d-13 INFR-d-14 INFR-d-15 INFR-d-16 INFR-d-17 INFR-d-18	Existing n/a Existing Underfunded Existing Existing Underfunded n/a NYC/blank	Planning Dept. City does not maintain waste water treatment facility Public Works / Cal Water / Santa Clara Valley Water Public Works / Cal Water / Santa Clara Valley Water Cal Water / Santa Clara Valley Water District / MSC Santa Clara Valley Water District	
INFR-d-12 INFR-d-13 INFR-d-14 INFR-d-15 INFR-d-16 INFR-d-17 INFR-d-18 INFR-e-1	Existing n/a Existing Underfunded Existing Underfunded n/a NYC/blank Existing	Planning Dept. City does not maintain waste water treatment facility Public Works / Cal Water / Santa Clara Valley Water Public Works / Cal Water / Santa Clara Valley Water Cal Water / Santa Clara Valley Water District / MSC Santa Clara Valley Water District	
INFR-d-12 INFR-d-13 INFR-d-14 INFR-d-15 INFR-d-16 INFR-d-17 INFR-d-18 INFR-e-1 INFR-e-2	Existing n/a Existing Underfunded Existing Existing Underfunded n/a NYC/blank Existing NYC/blank	Planning Dept. City does not maintain waste water treatment facility Public Works / Cal Water / Santa Clara Valley Water Public Works / Cal Water / Santa Clara Valley Water Cal Water / Santa Clara Valley Water District / MSC Santa Clara Valley Water District	
INFR-d-12 INFR-d-13 INFR-d-14 INFR-d-15 INFR-d-16 INFR-d-17 INFR-d-18 INFR-e-1 INFR-e-2 INFR-f-1	Existing n/a Existing Underfunded Existing Underfunded n/a NYC/blank Existing NYC/blank NYC/blank	Planning Dept. City does not maintain waste water treatment facility Public Works / Cal Water / Santa Clara Valley Water Public Works / Cal Water / Santa Clara Valley Water Cal Water / Santa Clara Valley Water District / MSC Santa Clara Valley Water District	
INFR-d-12 INFR-d-13 INFR-d-14 INFR-d-15 INFR-d-16 INFR-d-17 INFR-d-18 INFR-e-1 INFR-f-1 INFR-g-1	Existing n/a Existing Underfunded Existing Underfunded n/a NYC/blank Existing NYC/blank NYC/blank Existing NYC/blank Existing	Planning Dept. City does not maintain waste water treatment facility Public Works / Cal Water / Santa Clara Valley Water Public Works / Cal Water / Santa Clara Valley Water Cal Water / Santa Clara Valley Water District / MSC Santa Clara Valley Water District City of Los Altos Planning Dept.	

<u>INFR-g-5</u>	n/a	CITY NO LONGER MAINTAINS CERT PROGRAM / CITIZEN CORPS PROGRAM	
<u>INFR-g-6</u>	Existing	City of Los Altos Police Department / Los Altos IT Department. Currently on city website.	
INFR-g-7	NYC/blank		
LAND-a-1	Existing	Building Division / Planning Division	
LAND-a-2	Existing	Community Development	General Plan
LAND-a-3	n/a		
LAND-a-4	Under Study		
LAND-a-5	Under Study		
LAND-a-6	Existing	Community Development	
LAND-a-7	Existing	Community Development Dept	
LAND-a-8	Existing		
LAND-b-1	Existing	Community Development / Santa Clara County Fire Department	
LAND-b-2	Existing	Santa Clara County Fire Department	
LAND-c-1	Existing	Community Development Department	LAMC 12.60 General Plan
LAND-c-2	Existing	Los Altos Public Works Santa Clara Valley Water Dist	LAMC 12.60 General Plan
LAND-c-3	Existing	Los Altos Public Works / Community Development Dept	Santa Clara Valley Water
LAND-c-4	Existing	Community Development Department	12.60 LAMC
LAND-c-5	Very High	Community Development Department	Santa Clara Valley Water
LAND-c-6	Very High		Not taking lead
LAND-d-1	Existing	Community Development Department	General Plan
LAND-d-2	Existing	Community Development Department	General Plan
LAND-d-3	Existing	Community Development Department	General Plan
LAND-d-4	Existing	Community Development Department	General Plan
LAND-d-5	Existing	Community Development Department	General Plan
LAND-e-1	Existing	Community Development Department	General Plan
LAND-e-2	Existing	Community Development Department	General Plan
LAND-f-1	Existing	City Administration	General Plan
LAND-f-2	•	Community Development Department	
LAND-f-3	-	Community Development Department	
LAND-f-4	n/a		
LAND-f-5	n/a		
LAND-g-1	n/a		

Source: Association of Bay Area Governments, 2009.

13.7.3 Los Altos Attachment 3: Los Altos Exposure Analysis

This list includes all information on Los Altos' critical facilities and identifies which of the City's critical facilities are located in the mapped hazard areas. It should be noted that the critical facilities used in Section 13.4.2.2 have been updated since ABAG's conducted exposure analysis. There may be some discrepancies with the identified critical facilities in that section and those in Los Altos Attachment 3: Exposure Analysis.

ID	Critical Facility	Address	Туре	Occupancy	Own/Lease	Structure Type
33	restrooms	707 fremont avenue		N/A	own	Light wood-frame building less <= to 5,000 SQFT
34	restrooms	707 fremont avenue		N/A	own	Light wood-frame building less <= to 5,000 SQFT
35	portable sch-oak	1501 oak avenue		45	own	MH
36	city hall	1 n. san antonio rd		30	own	S 1/2
37	library	1 n san antonio road		20	own	Reinforced masonry with flexible floor and roof
1	Woodland Library	1975 Grant Road		N/A	N/A	N/A
2	restroom	portland & miramonte		N/A	own	Light wood-frame building less <= to 5,000 SQFT
3	classroom	1575 holt avenue		N/A	own	Light wood-frame building less <= to 5,000 SQFT
4	multi-purp@grnt pk	1575 holt avenue		N/A	own	Light wood-frame building less <= to 5,000 SQFT
5	restroom/park	fremont avenue & grant		N/A	own	Light wood-frame building less <= to 5,000 SQFT
6	shop & shed	707 fremont avenue		2	own	S3
7	garage	707 fremont avenue		1	own	Reinforced masonry with flexible floor and roof
8	corp yard	707 fremont avenue		N/A	own	Light wood-frame building less <= to 5,000 SQFT
	office/storage	707 fremont avenue		15	own	Light wood-frame building less <= to 5,000 SQFT
10	bike bridge	fremont av & permanente crk		N/A	own	Bridge
	police dept	1 n. san antonio rd		46	own	Wood-frame building > 5,000 SQFT
12	youth center	1 n. san antonio rd		3	own	Wood-frame building > 5,000 SQFT
13	history house	51 s san antonio road		N/A	own	Light wood-frame building less <= to 5,000 SQFT
	hillview hall cc	97 hillview ave		N/A	own	Light wood-frame building less <= to 5,000 SQFT
	multi-purpose	97 hillview ave		N/A	own	Light wood-frame building less <= to 5,000 SQFT
	administ bldg	97 hillview ave		12	own	Light wood-frame building less <= to 5,000 SQFT
	seni0r citizen	97 hillview ave		20	own	Light wood-frame building less <= to 5,000 SQFT
		97 hillview ave		N/A	own	Light wood-frame building less <= to 5,000 SQFT
	hillview home	183 hillview		5	own	Light wood-frame building less <= to 5,000 SQFT
20	stg garage	1 n. san antonio rd		N/A	own	Light wood-frame building less <= to 5,000 SQFT
21	san antonio club	647 s. san antonio		20	own	Light wood-frame building less <= to 5,000 SQFT
22	museum	1 n. san antonio rd		5	own	Wood-frame building > 5,000 SQFT
23	theatre - lact	97 hillview ave		N/A	own	S3
	hal brady	97 hillview ave		N/A	own	Light wood-frame building less <= to 5,000 SQFT
25	children center	97 hillview ave		45	own	Light wood-frame building less <= to 5,000 SQFT
		97 hillview ave		N/A	own	Light wood-frame building less <= to 5,000 SQFT
27	classrooms 13-15	97 hillview ave		N/A	own	Light wood-frame building less <= to 5,000 SQFT
28	bike bridge	hetch hetchy & adobe creek		N/A	N/A	Bridge
	garden bldg.	400 university ave		2	own	Light wood-frame building less <= to 5,000 SQFT
	shoop prk wc	400 university ave		N/A	own	Light wood-frame building less <= to 5,000 SQFT
	nature center	482 university ave		5	own	Light wood-frame building less <= to 5,000 SQFT
32	residence	482 university ave		4	own	Light wood-frame building less <= to 5,000 SQFT
					Structural	
	Critical Facility	Structure Information	Irregularities-Plan View	Irregularities Vertica		Retrofit
	restrooms	N/A	regular	hgh windows	N/A	N/A
	restrooms	N/A	half octagon	N/A	N/A	N/A
	portable sch-oak	N/A	regular	braced	N/A	N/A
	city hall	N/A	many Ig openings	also wd	N/A	Additn in 85 include evaluation
	library	N/A	L shaped	N/A	N/A	Additn in 85 include renov+evaluati
1	Woodland Library	N/A	N/A	N/A	N/A	N/A

					Structural	
ID 2	Critical Facility restroom	Structure Information	Irregularities-Plan View slight T	Irregularities Vertical	Assessment N/A	Retrofit N/A
		N/A	regular	hgh windows		N/A
		Was part of Grant Park School	high windows	N/A		N/A
		N/A	slight T	N/A		N/A
		N/A	regular	large openings		N/A
		N/A	wide T	lg openings, addition		N/A
	5 5	N/A	long rectangle	large openings		N/A
	1 2	N/A	regular	N/A		N/A
		N/A	bike bridge	N/A		N/A
		N/A	complex L	also wd		N/A
		N/A	complex L	also wd		N/A
		N/A	farm house	bolts, crip.wall, plywd		N/A
		Was school	slight L	N/A		N/A
		N/A	regular	hgh windows		N/A
		N/A	regular	large openings		N/A
		N/A	regular	hgh windows	N/A	N/A
		N/A	regular	hgh windows		N/A
		N/A	part 2 story	with porch		N/A
20	stg garage	N/A	lg openings	needs bolts	N/A	nonflam strge
		N/A	L shaped	bolts, plywd		N/A
22	museum	N/A	no data	N/A	N/A	N/A
23	theatre - lact	N/A	large openings	N/A		N/A
24	hal brady	N/A	regular	large openings		N/A
		N/A	regular	large openings		N/A
		N/A	regular	hgh windows		N/A
		N/A	regular	hgh windows		N/A
		N/A	N/A	N/A		N/A
		Bolts ok and no cripple wall	above grnd basemt	N/A		N/A
		N/A	regular	N/A		N/A
		N/A	complex U	tile roof		N/A
		N/A	L shaped	cripple wall		N/A
ID	Critical Facility	Anchored Equipment	Alternate Power	Sprinklers	Roof Material	Year Built
		no	no	no		N/A
		no	no	no		N/A
		no	no	no		N/A
		no	yes	yes		N/A
	5	no	no	yes		N/A
	<u>,</u>	N/A	N/A	N/A		N/A
		no	no	no		N/A
		no	no	no	· ·	N/A
	multi-purp@grnt pk		no	no		N/A
		no	no	no		N/A N/A
		no	no	yes		N/A N/A
	<u> </u>	no	no no	no		N/A N/A
		no		no		
9	office/storage	no	no	no	Wood Shake	N/A

ID Critical Facility	Anchored Equipment	Alternate Power	Sprinklers	Roof Material	Year Built
10 bike bridge	no	no	no	N/A	N/A
11 police dept	no	yes	yes	Wood Shake	N/A
12 youth center	no	no	no		N/A
13 history house	no	no	no		N/A
14 hillview hall cc	no	no	no		N/A
15 multi-purpose	no	no	no		N/A
16 administ bldg	no	yes	no	asphalt	N/A
17 seni0r citizen	no	no	no		N/A
18 classrooms 16-18	no	no	no		N/A
19 hillview home	no	no	no		N/A
20 stg garage	no	no	no		N/A
21 san antonio club	no	no	yes		N/A
22 museum	no	no	yes		N/A
23 theatre - lact	no	no	no		N/A
24 hal brady	no	no	no		N/A
25 children center		no	no		N/A
26 classrooms 7,8,9		no	no		N/A
27 classrooms 13-15		no	no		N/A
28 bike bridge	N/A	N/A	N/A		N/A
29 garden bldg.		no	yes		N/A
30 shoop prk wc		no	no		N/A
31 nature center		no	no		N/A
32 residence	no	no	no	Wood Shake	N/A
				Contents Insured	
ID Critical Facility	Stories	Capacity	Bldg Insured Value	Contents Insured Value	
33 restrooms	Stories	Capacity 160	Bldg Insured Value 36946	Contents Insured Value 0	
33 restrooms 34 restrooms	Stories	Capacity 160 132	Bldg Insured Value 36946 29344	Contents Insured Value 0	
33 restrooms34 restrooms35 portable sch-oak	Stories	Capacity 160 132 1000	Bldg Insured Value 36946 29344 97638	Contents Insured Value 0 0 0	
33 restrooms34 restrooms35 portable sch-oak36 city hall	Stories	Capacity 160 132 1000 10260	Bldg Insured Value 36946 29344 97638 1258765	Contents Insured Value 0 0 0 525358	
33 restrooms34 restrooms35 portable sch-oak36 city hall37 library	Stories 1 1 1 1 1 1 1 1 1 1 1 1 1 1 1 1 1 1 1	Capacity 160 132 1000 10260 28420	Bldg Insured Value 36946 29344 97638 1258765 2484542	Contents Insured Value 0 0 0 525358 0	
33 restrooms34 restrooms35 portable sch-oak36 city hall37 library1 Woodland Library	Stories 1 1 1 1 1 1 1 1 1 1 1 1 1 1 1 1 1 1 1	Capacity 160 132 1000 10260 28420 N/A	Bldg Insured Value 36946 29344 97638 1258765 2484542 N/A	Contents Insured Value 0 0 0 525358 0 N/A	
33 restrooms34 restrooms35 portable sch-oak36 city hall37 library1 Woodland Library2 restroom	Stories 1 1 1 1 1 1 1 1 1 1 1 1 1 1 1 1 1 1 1	Capacity 160 132 1000 10260 28420 N/A 341	Bldg Insured Value 36946 29344 97638 1258765 2484542 N/A 34409	Contents Insured Value 0 0 0 525358 0 N/A 0	
33 restrooms34 restrooms35 portable sch-oak36 city hall37 library1 Woodland Library2 restroom3 classroom	Stories 1 1 1 1 1 N/A 1 1 1	Capacity 160 132 1000 10260 28420 N/A 341 4806	Bldg Insured Value 36946 29344 97638 1258765 2484542 N/A 34409 536071	Contents Insured Value 0 0 0 525358 0 N/A 0 0 0	
 33 restrooms 34 restrooms 35 portable sch-oak 36 city hall 37 library 1 Woodland Library 2 restroom 3 classroom 4 multi-purp@grnt pk 	Stories 1 1 1 1 1 N/A 1 1 1 1 1 1 1 1 1 1 1 1	Capacity 160 132 1000 10260 28420 N/A 341 4806 0	Bldg Insured Value 36946 29344 97638 1258765 2484542 N/A 34409 536071 625758	Contents Insured Value 0 0 0 525358 0 N/A 0 0 0 0 0	
 33 restrooms 34 restrooms 35 portable sch-oak 36 city hall 37 library 1 Woodland Library 2 restroom 3 classroom 4 multi-purp@grnt pk 5 restroom/park 	Stories 1 1 1 1 1 N/A 1 1 1 1 1 1 1 1 1 1 1 1	Capacity 160 132 1000 10260 28420 N/A 341 4806 0 376	Bidg Insured Value 36946 29344 97638 1258765 2484542 N/A 34409 536071 625758 40922	Contents Insured Value 0 0 0 525358 0 N/A 0 0 0 0 0 0 0	
 33 restrooms 34 restrooms 35 portable sch-oak 36 city hall 37 library 1 Woodland Library 2 restroom 3 classroom 4 multi-purp@grnt pk 5 restroom/park 6 shop & shed 	Stories 1 1 1 1 1 N/A 1 1 1 1 1 1 1 1 1 1 1 1	Capacity 160 132 1000 10260 28420 N/A 341 4806 0 376 10200	Bldg Insured Value 36946 29344 97638 1258765 2484542 N/A 34409 536071 625758 40922 466832	Contents Insured Value 0 0 0 525358 0 N/A 0 0 0 0 0 0 0 0 0 0	
 33 restrooms 34 restrooms 35 portable sch-oak 36 city hall 37 library 1 Woodland Library 2 restroom 3 classroom 4 multi-purp@grnt pk 5 restroom/park 6 shop & shed 7 garage 	Stories 1 1 1 1 1 N/A 1 1 1 1 1 1 1 1 1 1 1 1	Capacity 160 132 1000 10260 28420 N/A 341 4806 0 376 10200 3234	Bidg Insured Value 36946 29344 97638 1258765 2484542 N/A 34409 536071 625758 40922 466832 262671	Contents Insured Value 0 0 0 525358 0 N/A 0 0 0 0 0 0 0 0 0 0 0 0	
33restrooms34restrooms35portable sch-oak36city hall37library1Woodland Library2restroom3classroom4multi-purp@grnt pk5restroom/park6shop & shed7garage8corp yard	Stories 1	Capacity 160 132 1000 10260 28420 N/A 341 4806 0 376 10200 3234 1600	Bldg Insured Value 36946 29344 97638 1258765 2484542 N/A 34409 536071 625758 40922 466832 262671 74754	Contents Insured Value 0 0 0 525358 0 N/A 0 0 0 0 0 0 0 0 0 0 0 0 0 0 0 0 0 0 0	
 33 restrooms 34 restrooms 35 portable sch-oak 36 city hall 37 library 1 Woodland Library 2 restroom 3 classroom 4 multi-purp@grnt pk 5 restroom/park 6 shop & shed 7 garage 8 corp yard 9 office/storage 	Stories 1	Capacity 160 132 1000 10260 28420 N/A 341 4806 0 376 10200 3234 1600 6000	Bldg Insured Value 36946 29344 97638 1258765 2484542 N/A 34409 536071 625758 40922 466832 262671 74754 599545	Contents Insured Value 0 0 0 525358 0 N/A 0	
 33 restrooms 34 restrooms 35 portable sch-oak 36 city hall 37 library 1 Woodland Library 2 restroom 3 classroom 4 multi-purp@grnt pk 5 restroom/park 6 shop & shed 7 garage 8 corp yard 9 office/storage 10 bike bridge 	Stories 1 0	Capacity 160 132 1000 10260 28420 N/A 341 4806 0 376 10200 3234 1600 6000 0	Bldg Insured Value 36946 29344 97638 1258765 2484542 N/A 34409 536071 625758 40922 466832 262671 74754 599545 67000	Contents Insured Value 0 0 0 525358 0 N/A 0 0 0 0 0 0 0 0 0 0 0 0 0 0 0 0 0 0 0	
 33 restrooms 34 restrooms 35 portable sch-oak 36 city hall 37 library 1 Woodland Library 2 restroom 3 classroom 4 multi-purp@grnt pk 5 restroom/park 6 shop & shed 7 garage 8 corp yard 9 office/storage 10 bike bridge 11 police dept 	Stories 1 </td <td>Capacity 160 132 1000 10260 28420 N/A 341 4806 0 376 10200 3234 1600 6000 0 9935</td> <td>Bldg Insured Value 36946 29344 97638 1258765 2484542 N/A 34409 536071 625758 40922 466832 262671 74754 599545 67000 1639488</td> <td>Contents Insured Value 0 0 0 525358 0 N/A 0 0 0 0 0 0 0 0 0 0 0 0 0 0 0 0 0 0 0</td> <td></td>	Capacity 160 132 1000 10260 28420 N/A 341 4806 0 376 10200 3234 1600 6000 0 9935	Bldg Insured Value 36946 29344 97638 1258765 2484542 N/A 34409 536071 625758 40922 466832 262671 74754 599545 67000 1639488	Contents Insured Value 0 0 0 525358 0 N/A 0 0 0 0 0 0 0 0 0 0 0 0 0 0 0 0 0 0 0	
 33 restrooms 34 restrooms 35 portable sch-oak 36 city hall 37 library 1 Woodland Library 2 restroom 3 classroom 4 multi-purp@grnt pk 5 restroom/park 6 shop & shed 7 garage 8 corp yard 9 office/storage 10 bike bridge 11 police dept 12 youth center 	Stories 1	Capacity 160 132 1000 10260 28420 N/A 341 4806 0 376 10200 3234 1600 6000 0 9935 5940	Bldg Insured Value 36946 29344 97638 1258765 2484542 N/A 34409 536071 625758 40922 466832 262671 74754 599545 67000 1639488 491954	Contents Insured Value 0 0 0 525358 0 N/A 0	
 33 restrooms 34 restrooms 35 portable sch-oak 36 city hall 37 library 1 Woodland Library 2 restroom 3 classroom 4 multi-purp@grnt pk 5 restroom/park 6 shop & shed 7 garage 8 corp yard 9 office/storage 10 bike bridge 11 police dept 12 youth center 13 history house 	Stories 1 2	Capacity 160 132 1000 10260 28420 N/A 341 4806 0 376 10200 3234 1600 6000 0 9935 5940 2247	Bldg Insured Value 36946 29344 97638 1258765 2484542 N/A 34409 536071 625758 40922 466832 262671 74754 599545 67000 1639488 491954 178530	Contents Insured Value 0 0 0 525358 0 N/A 0 0 0 0 0 0 0 0 0 0 0 0 0 0 0 0 0 0 0	
 33 restrooms 34 restrooms 35 portable sch-oak 36 city hall 37 library 1 Woodland Library 2 restroom 3 classroom 4 multi-purp@grnt pk 5 restroom/park 6 shop & shed 7 garage 8 corp yard 9 office/storage 10 bike bridge 11 police dept 12 youth center 13 history house 14 hillview hall cc 	Stories 1 2 1 2 1	Capacity 160 132 1000 10260 28420 N/A 341 4806 0 376 10200 3234 1600 6000 0 9935 5940 2247 4334	Bldg Insured Value 36946 29344 97638 1258765 2484542 N/A 34409 536071 625758 40922 466832 262671 74754 599545 67000 1639488 491954 178530 502527	Contents Insured Value 0 0 0 525358 0 N/A 0 0 0 0 0 0 0 0 0 0 0 0 0 0 0 0 0 0 0	
33restrooms34restrooms35portable sch-oak36city hall37library1Woodland Library2restroom3classroom4multi-purp@grnt pk5restroom/park6shop & shed7garage8corp yard9office/storage10bike bridge11police dept12youth center13history house14hillview hall cc15multi-purpose	Stories 1 2 1 1 1 1 <t< td=""><td>Capacity 160 132 1000 10260 28420 N/A 341 4806 0 376 10200 3234 1600 6000 0 9935 5940 2247 4334 3709</td><td>Bldg Insured Value 36946 29344 97638 1258765 2484542 N/A 34409 536071 625758 40922 466832 262671 74754 599545 67000 1639488 491954 178530 502527 349051</td><td>Contents Insured Value 0 0 0 525358 0 N/A 0 0 0 0 0 0 0 0 0 0 0 0 0 0 0 0 0 0 0</td><td></td></t<>	Capacity 160 132 1000 10260 28420 N/A 341 4806 0 376 10200 3234 1600 6000 0 9935 5940 2247 4334 3709	Bldg Insured Value 36946 29344 97638 1258765 2484542 N/A 34409 536071 625758 40922 466832 262671 74754 599545 67000 1639488 491954 178530 502527 349051	Contents Insured Value 0 0 0 525358 0 N/A 0 0 0 0 0 0 0 0 0 0 0 0 0 0 0 0 0 0 0	
 33 restrooms 34 restrooms 35 portable sch-oak 36 city hall 37 library 1 Woodland Library 2 restroom 3 classroom 4 multi-purp@grnt pk 5 restroom/park 6 shop & shed 7 garage 8 corp yard 9 office/storage 10 bike bridge 11 police dept 12 youth center 13 history house 14 hillview hall cc 	Stories 1 2 1 1 1 1 1 1 1 1 1 1 1 1 1 1 1 1	Capacity 160 132 1000 10260 28420 N/A 341 4806 0 376 10200 3234 1600 6000 0 9935 5940 2247 4334	Bldg Insured Value 36946 29344 97638 1258765 2484542 N/A 34409 536071 625758 40922 466832 262671 74754 599545 67000 1639488 491954 178530 502527	Contents Insured Value 0 0 0 525358 0 N/A 0 0 0 0 0 0 0 0 0 0 0 0 0 0 0 0 0 0 0	

				Contents Insured	
ID Critical Facility	Stories	Capacity	Bldg Insured Value	Value	
18 classrooms 16-18		3424	345555	0	
19 hillview home		1132	162062	0	
20 stg garage		1357	80065	0	
21 san antonio club		1668	151809	4064	
22 museum		28420	2484542	0	
23 theatre - lact		3920	255966	0	
24 hal brady		3072	347941	0	
25 children center		3424	359227	0	
26 classrooms 7,8,9		3649	351546	0	
27 classrooms 13-15	1	3200	334479	0	
28 bike bridge	0	0	0	0	
29 garden bldg.		5692	752430	0	
30 shoop prk wc		312	52090	0	
31 nature center		3077	387677	0	
32 residence		1082	129760	0	
		Wildland-Urban Interface (WUI)			
ID Critical Facility	# of Dams	Fire Threat	Wildfire Threat	FEMA Flood Zone	Tsunami
33 restrooms				Outside Floodplain	
34 restrooms		Fire-Threatened Area	Moderate	Outside Floodplain	
35 portable sch-oak	-	Fire-Threatened Area	Moderate		Not Affected
36 city hall		Outside WUI hazard area	Moderate		Not Affected
37 library		Outside WUI hazard area	Moderate	100 Year Flood	Not Affected
		N/A			N/A
2 restroom		Outside WUI hazard area	Moderate		Not Affected
3 classroom		Fire-Threatened Area	Moderate		Not Affected
4 multi-purp@grnt pk		Fire-Threatened Area			Not Affected
5 restroom/park		Outside WUI hazard area	Moderate		Not Affected
6 shop & shed		Fire-Threatened Area	Moderate		Not Affected
7 garage		Fire-Threatened Area	Moderate Moderate	500 Year Flood	Not Affected
8 corp yard		Fire-Threatened Area			Not Affected
9 office/storage		Fire-Threatened Area Fire-Threatened Area	Moderate Moderate		Not Affected Not Affected
10 bike bridge 11 police dept		Outside WUI hazard area			Not Affected
12 youth center		Outside WUI hazard area	Moderate		Not Affected
13 history house		Outside WUI hazard area	Moderate		Not Affected
14 hillview hall cc		Outside WUI hazard area	Moderate	500 Year Flood	Not Affected
15 multi-purpose		Outside WUI hazard area	Moderate	500 Year Flood	Not Affected
16 administ bldg					Not Affected
17 seni0r citizen					Not Affected
18 classrooms 16-18					Not Affected
19 hillview home					Not Affected
20 stg garage					Not Affected
20 sig garage 21 san antonio club		Outside WUI hazard area			Not Affected
22 museum		Outside WUI hazard area			Not Affected
23 theatre - lact		Outside WUI hazard area			Not Affected
24 hal brady					Not Affected
24 nai biauy	0		MOUEIALE		NUL AIIECIEU

			Wildland-Urban Interface (WUI)			
ID	Critical Facility	# of Dams	Fire Threat	Wildfire Threat	FEMA Flood Zone	Tsunami
25	children center		Outside WUI hazard area	Moderate	500 Year Flood	Not Affected
	classrooms 7,8,9		Outside WUI hazard area	Moderate		Not Affected
27	classrooms 13-15	0	Outside WUI hazard area	Moderate	500 Year Flood	Not Affected
	bike bridge	0	Fire-Threatened Area	Moderate	100 Year Flood	Not Affected
	garden bldg.	0	Fire-Threatened Area	Moderate	500 Year Flood	Not Affected
30	shoop prk wc	0	Fire-Threatened Area	Moderate	500 Year Flood	Not Affected
	nature center		Fire-Threatened Area	Moderate		Not Affected
32	residence	0	Fire-Threatened Area	Moderate		Not Affected
					Liquefaction	
ID	Critical Facility	Existing Landslide Areas	EQ-Induced Landslide	EQ Shake Potential	Susceptibility	EQ-Induced Liquefaction
	restrooms	Few Landslides	Mapping Planned			Mapping Planned
	restrooms	Few Landslides	Mapping Planned			Mapping Planned
	•	Surficial Deposits	Outside of CGS Landslide Zone		Moderate	Outside of CGS Liquefaction Zone
	city hall	Surficial Deposits	Mapping in Progress		Moderate	Mapping in Progress
		Surficial Deposits	Mapping in Progress			Mapping in Progress
	,	N/A	N/A	N/A		N/A
		Surficial Deposits	Outside of CGS Landslide Zone			Outside of CGS Liquefaction Zone
		Surficial Deposits	Outside of CGS Landslide Zone			Outside of CGS Liquefaction Zone
	multi-purp@grnt pk		Outside of CGS Landslide Zone			Outside of CGS Liquefaction Zone
		Surficial Deposits	Outside of CGS Landslide Zone			Outside of CGS Liquefaction Zone
	shop & shed	Surficial Deposits	Outside of CGS Landslide Zone			Outside of CGS Liquefaction Zone
	garage	Surficial Deposits	Outside of CGS Landslide Zone			Outside of CGS Liquefaction Zone
		Surficial Deposits	Outside of CGS Landslide Zone			Outside of CGS Liquefaction Zone
		Surficial Deposits	Outside of CGS Landslide Zone			Outside of CGS Liquefaction Zone
	bike bridge	Surficial Deposits	Outside of CGS Landslide Zone			Outside of CGS Liquefaction Zone
	police dept	Surficial Deposits	Outside of CGS Landslide Zone			Outside of CGS Liquefaction Zone
	youth center	Surficial Deposits	Outside of CGS Landslide Zone			Outside of CGS Liquefaction Zone
	history house	Surficial Deposits	Outside of CGS Landslide Zone			Outside of CGS Liquefaction Zone
	hillview hall cc	Surficial Deposits	Outside of CGS Landslide Zone			Outside of CGS Liquefaction Zone
		Surficial Deposits	Outside of CGS Landslide Zone			Outside of CGS Liquefaction Zone
		Surficial Deposits	Outside of CGS Landslide Zone			Outside of CGS Liquefaction Zone
		Surficial Deposits	Outside of CGS Landslide Zone			Outside of CGS Liquefaction Zone
		Surficial Deposits	Outside of CGS Landslide Zone			Outside of CGS Liquefaction Zone
	hillview home	Surficial Deposits	Outside of CGS Landslide Zone			Outside of CGS Liquefaction Zone
	stg garage	Surficial Deposits	Outside of CGS Landslide Zone			Outside of CGS Liquefaction Zone
	san antonio club	Surficial Deposits	Outside of CGS Landslide Zone			Outside of CGS Liquefaction Zone
	museum	Surficial Deposits	Outside of CGS Landslide Zone			Outside of CGS Liquefaction Zone
		Surficial Deposits	Outside of CGS Landslide Zone			Outside of CGS Liquefaction Zone
		Surficial Deposits	Outside of CGS Landslide Zone			Outside of CGS Liquefaction Zone
		Surficial Deposits	Outside of CGS Landslide Zone			Outside of CGS Liquefaction Zone
		Surficial Deposits	Outside of CGS Landslide Zone			Outside of CGS Liquefaction Zone
		Surficial Deposits	Outside of CGS Landslide Zone			Outside of CGS Liquefaction Zone
	bike bridge	Surficial Deposits	Outside of CGS Landslide Zone		Very High	Liquefaction Hazard Zone
		Surficial Deposits	Outside of CGS Landslide Zone			Outside of CGS Liquefaction Zone
		Surficial Deposits	Outside of CGS Landslide Zone			Outside of CGS Liquefaction Zone
31	nature center	Surficial Deposits	Outside of CGS Landslide Zone	75	Low	Outside of CGS Liquefaction Zone

ID Critical Fac	ility Sea Level Risk 16"	Sea Level Rise 55"			
32 residence	Surficial Deposits	Outside of CGS Landslide Zone	75 L	.OW	Outside of CGS Liquefaction Zone
33 restrooms	Not Affected	Not Affected			
34 restrooms	Not Affected	Not Affected			
35 portable sch-o		Not Affected			
ID Critical Fac		Sea Level Rise 55"			
36 city hall	Not Affected	Not Affected			
37 library	Not Affected	Not Affected			
1 Woodland Lib	rary N/A	N/A			
2 restroom	Not Affected	Not Affected			
3 classroom	Not Affected	Not Affected			
4 multi-purp@gr	nt pk Not Affected	Not Affected			
5 restroom/park		Not Affected			
6 shop & shed	Not Affected	Not Affected			
7 garage	Not Affected	Not Affected			
8 corp yard	Not Affected	Not Affected			
9 office/storage	Not Affected	Not Affected			
10 bike bridge	Not Affected	Not Affected			
11 police dept	Not Affected	Not Affected			
12 youth center	Not Affected	Not Affected			
13 history house	Not Affected	Not Affected			
14 hillview hall cc	Not Affected	Not Affected			
15 multi-purpose	Not Affected	Not Affected			
16 administ bldg	Not Affected	Not Affected			
17 seni0r citizen	Not Affected	Not Affected			
18 classrooms 16	5-18 Not Affected	Not Affected			
19 hillview home	Not Affected	Not Affected			
20 stg garage	Not Affected	Not Affected			
21 san antonio cl		Not Affected			
22 museum	Not Affected	Not Affected			
23 theatre - lact	Not Affected	Not Affected			
24 hal brady	Not Affected	Not Affected			
25 children cente		Not Affected			
26 classrooms 7,		Not Affected			
27 classrooms 13		Not Affected			
28 bike bridge	Not Affected	Not Affected			
29 garden bldg.	Not Affected	Not Affected			
30 shoop prk wc		Not Affected			
31 nature center	Not Affected	Not Affected			
32 residence	Not Affected	Not Affected			